

December 31, 2020 January 28, 2021

Revised February 1, 2021

Revised February 3, 2021

Table of Contents

1.	Sunshine Mile District ("SMD") Overview	I-1
A.	Introduction	
В.	Purpose	I-2
C.	Infrastructure	I-3
D.	Historic Preservation	I-5
II. E	Establishment & Administration of SMD	II-1
Α.	Establishment of Sunshine Mile District	
В.	Conflict of Laws	
C.	PDSD Application Requirements	II-2
D.	Review Process	II-2
E.	Urban Design Best Practices	
III. S	Standards & Guidelines	
A.	Definitions	III-1
В.	Land Use	III-3
C.	Affordable Housing	III-8
D.	Streetscape Design	III-10
E.	Shade	
F.	Development Transition Standards	
G.	Pedestrian Circulation	III-13
Н.	Mobility & Parking	III-15
I.	Landscaping	III-23
J.	Open Space	
K.	Historic Preservation	III-25
L.	Signage	III-28
M.	Environmentally Conscious Design Practices	
IV. S	SMD Subdistricts	IV-1
Α.	Euclid/Park Subdistrict	IV-1

В.	Bungalow Subdistrict	IV-14
C.	Kino Subdistrict	IV-21
D.	Mid-Century Subdistrict	IV-33
.		
rabi	e of Figures	
Figure	e I.A: Sunshine Mile District Boundaries	1-4
Figure	e III.B: Mid-Century Land Use	-7
Figure	e IV.A.1: Euclid/Park Subdistrict Map	IV-3
Figure	e IV.A.4.a(2)(a): Park Subarea – Building Placement	IV-4
Figure	e IV.A.4.a(2)(b): Park Subarea – Building Height	IV-5
Figure	e IV.A.4.a(2)(c): Park Subarea – Open Space	IV-6
Figure	e IV.A.4.a(2)(d): Park Subarea – Building Massing	IV-7
Figure	e IV.A.4.b(2)(a): Euclid Subarea – Building Placement	IV-9
Figure	e IV.A.4.b(2)(b): Euclid Subarea – Building Height	IV-10
Figure	e IV.A.4.b(2)(c): Euclid Subarea – Open Space	IV-11
Figure	e IV.A.4.b(2)(d): Euclid Subarea – Building Massing	IV-12
Figure	e IV.B.1: Bungalow Subdistrict Map	IV-15
Figure	e IV.B.4.b(1): Bungalow Subdistrict – Building Placement	IV-17
Figure	e IV.B.4.b(2): Bungalow Subdistrict – Building Height	IV-18
Figure	e IV.B.4.b(3): Bungalow Subdistrict – Open Space	IV-19
Figure	e IV.B.4.b(4): Bungalow Subdistrict – Building Massing	IV-20
Figure	e IV.C.1: Kino Subdistrict Map	IV-22
Figure	e IV.C.4.a(2)(a): Kino North Subarea – Building Placement	IV-24
Figure	e IV.C.4.a(2)(b): Kino North Subarea – Building Height	IV-25

SUNSHINE MILE DISTRICT

Figure IV.C.4.a(2)(c): Kino North Subarea – Open Space	.IV-26
Figure IV.C.4.a(2)(d): Kino North Subarea – Building Massing	.IV-27
Figure IV.C.4.b(2)(a): Kino South Subarea – Building Placement	.IV-29
Figure IV.C.4.b(2)(b): Kino South Subarea – Building Height	.IV-30
Figure IV.C.4.b(2)(c): Kino South Subarea – Open Space	. IV-3´
Figure IV.C.4.b(2)(d): Kino South Subarea – Building Massing	.IV-32
Figure IV.D.1: Mid-Century Subdistrict Map	.IV-34
Figure IV.D.4.b(1): Mid-Century Subdistrict – Building Placement	.IV-37
Figure IV.D.4.b(2): Mid-Century Subdistrict – Building Height	.IV-38
Figure IV.D.4.b(3): Mid-Century Subdistrict – Open Space	.IV-39
Figure IV.D.4.b(4): Mid-Century Subdistrict – Building Massing	.IV-40

I. Sunshine Mile District ("SMD") Overview

A. Introduction

On March 19, 2019, in accordance with Section 5.13 (Urban Overlay District, "UOD") of the Unified Development Code ("UDC"), the City of Tucson's ("City") Mayor and Council initiated a UOD rezoning for a geographic area along Broadway Boulevard from Euclid Avenue to Country Club Road (the "Sunshine Mile"). This UOD is known as the Sunshine Mile District ("SMD") and conforms to the policies adopted in Plan Tucson, the City of Tucson General and Sustainability Plan, and the surrounding Area and Neighborhood Plans, including the University and Arroyo Chico Area Plans and the Miles, Sam Hughes and Broadmoor-Broadway Village Neighborhood Plans. The SMD has been divided into four (4) Subdistricts and two (2) of those Subdistricts are broken down into Subareas based on location, character of existing development and opportunities for future development. Figure I.A depicts the overall SMD boundary and identifies the Subdistricts and Subareas within the SMD. Descriptions of each Subdistrict and Subarea are included in Subsection IV (SMD Subdistricts).

Within the SMD, a property owner may choose to develop property in conformance with the existing underlying zoning or utilize the UOD's flexible, mixed-use standards, which promote transit-oriented site and building design (the "SMD Zoning Option"). Transit-Oriented Development refers to mixed-use urban infill designed to maximize access to public transportation and encourage transit ridership. Other UOD policies encourage urban and architectural design features that ensure pedestrian and bicyclist comfort and the use of the best practices for Transit-Oriented Design.

The SMD does not preclude a property owner from pursuing a separate rezoning, if desired. A property owner who chooses the SMD Zoning Option cannot revert to the underlying zoning standards without applying for a Modification of Zoning Requirements or pursuing a separate rezoning. Any Project that has demolished an eligible, individually listed or Contributing historic structure after XXX (date of ordinance adoption) may not utilize the SMD.

B. Purpose

The primary purpose of the SMD is to support economic vitality along a multi-modal transportation corridor that forwards community values, embraces its historic features, enhances the character of the Sunshine Mile and is compatible with surrounding existing uses. The SMD demonstrates compliance with Plan Tucson and applicable Area and Neighborhood Plans by

- Encouraging sustainable infill development that supports vibrant urban pedestrian-, bicycle- and transit-oriented neighborhoods.
- Supporting a diverse mix of uses along the corridor that encourages economic revitalization synergistic with surrounding neighborhoods.
- Enhancing the sense of place exhibited by the Sunshine Mile.
- Recognizing there are four Subdistricts along the Sunshine Mile, each with a distinct character, as described within Section IV of this UOD.
- Protecting historic architectural styles that encourages retention and restoration of historic resources.
- Encouraging development compatible with the existing historic resources and neighborhoods.
- Encouraging creative infill development by establishing urban development standards with flexibility to meet the unique physical constraints of properties along the Sunshine Mile.
- Promoting compatibility with existing properties through the use of creative design practices that are sensitive to the desert environment.
- Offering development incentives by permitting modifications to development requirements and offering flexible design solutions based on industry best practices.
- Promoting infill development that builds on existing and future transportation modes that are emerging in a community committed to reducing its carbon footprint.
- Creating a streamlined development review process that encourages neighborhood participation.

The Broadway: Euclid to Country Club Improvement Project ("Broadway Project") will have significant impacts on properties along and near the Broadway corridor, especially on the north side of Broadway Boulevard where the alignment has resulted in full or partial acquisitions to accommodate the planned improvements. These acquisitions have reduced the depth and size of many parcels, thereby creating properties that do not conform to current zoning regulations, particularly setback and parking requirements. This makes

redevelopment along the Sunshine Mile more challenging, and addressing these challenges is a primary goal of the SMD.

C. Infrastructure

Significant public investment in roadway, utility, transit and infrastructure improvements has been made in the SMD area. Voters approved the Broadway Project and its half-cent sales tax funding in May 2006 as part of the 2.1-billion-dollar Regional Transportation ("RTA") plan. The improvements to the Sunshine Mile include widening Broadway Boulevard to 6 lanes with bike lanes, sidewalks and landscaping.

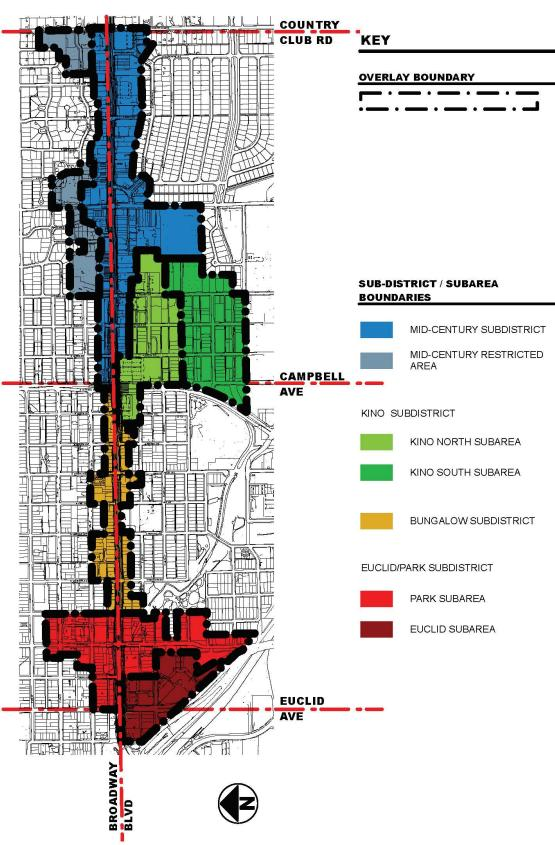


Figure I.A: Sunshine Mile District Boundaries

D. Historic Preservation

The SMD contains historic properties that contribute to the character of the Sunshine Mile and the surrounding areas. There are multiple historic neighborhoods that are within or Adjacent to the SMD, including Iron Horse, Pie Allen, Rincon Heights and Sam Hughes. The Broadmoor-Broadway Village Neighborhood is also seeking designation as a National Historic Register District. In addition, a nomination to designate the Sunshine Mile as a historic district was approved by the State in May 2020. A key goal of the SMD is to honor the Sunshine Mile's history, and as such, the SMD discourages demolition throughout the entire SMD of eligible, individually listed and Contributing Properties and encourages their preservation by supporting their retention, restoration and Adaptive Reuse.

The SMD Zoning Option is not available to a property that would result in any of the following:

- 1. The demolition of an eligible, individually listed or Contributing Property.
- 2. A modification including alteration, addition or partial demolition of an eligible, individually listed or Contributing Property that, as determined by the City of Tucson Historic Preservation Officer ("CHPO"), does not meet the U.S. Secretary of Interior's Standards for Treatment of Historic Buildings and would cause a building or structure to be no longer eligible or de-listed from the National Register of Historic Places.

II. Establishment & Administration of SMD

- A. Establishment of Sunshine Mile District
 - 1. The SMD was established by Ordinance #XXXX, adopted by the Mayor and Council on XXXXXX.
 - 2. The Mayor and Council may amend or dissolve the SMD by separate ordinance, pursuant to UDC Section 3.5.3, Zoning Examiner Legislative Procedure.
 - 3. The SMD's boundaries shall be identified on the City's Zoning Maps.
 - 4. A property owner may elect to develop and use his/her property either utilizing the existing underlying zoning district or the SMD Zoning Option. Applications and plans submitted utilizing the SMD Zoning Option shall comply with the regulations herein, including Section IV (SMD Subdistricts), as applicable.
 - 5. A Planned Area Development ("PAD") provides the primary zoning and design standards for a property. Use of the SMD Zoning Option by a property with PAD zoning is subject to approval by PDSD.
 - 6. Unless otherwise permitted, the SMD Zoning Option cannot be used in conjunction with other waivers or modification provisions of the UDC, and the Applicant cannot select the provisions of other overlay zones.
 - 7. The SMD Zoning Option for a property shall be effective upon the issuance of a Certificate of Occupancy ("C of O") or at time of final inspection, as applicable, for a Project being developed or altered in accordance with the SMD requirements. The owner of an existing development in the SMD may elect to change or expand the use of the property utilizing the SMD requirements by so stating in the required SMD Application, and the election of the SMD Zoning Option shall be effective upon the issuance of the C of O or at time of final inspection.
 - 8. A property owner using the SMD Zoning Option shall have his/her existing zoning designation prefaced by a "U" on the City's Zoning Maps upon issuance of a C of O using the UOD.
 - 9. Figures contained in this document are for illustrative purposes only. Unless otherwise specifically indicated, figures are not to scale.

B. Conflict of Laws

The requirements and standards of the SMD should be interpreted to avoid conflict whenever possible with other UDC provisions, and flexible alternatives to support innovative

design solutions are encouraged. Where the standards of this Section conflict with other Sections of the UDC, the standards of this Section shall control.

C. PDSD Application Requirements

An Applicant electing to develop utilizing the SMD Zoning Option must submit an SMD Application demonstrating compliance with applicable SMD development design standards and requirements. For all Projects that include site or exterior building modifications, the SMD Application shall include a Development Package prepared in compliance with City Administrative Manual Section 2-06.0.0 and/or any other materials required by the Planning and Development Services Department ("PDSD") Director to demonstrate compliance with the SMD. SMD Applications that only request a change in use (with minimal or no site or exterior building modifications) do not require the preparation of a Development Package. The SMD Application must clearly state the Applicant's intention to use the SMD Zoning Option in lieu of the existing underlying zoning.

Prior to Application submittal, the Applicant may request in writing a modification or waiver of specific SMD Application requirements from the PDSD Director, subject to the following:

- 1. The Applicant shall specifically identify the submittal requirement(s) for which a modification or waiver is requested and provide a rationale for the request.
- 2. The PDSD Director shall determine whether to grant the modification or waiver request within ten (10) working days. In making the decision, the PDSD Director shall consider the purpose statements of the SMD and the applicable General Plan, Neighborhood Plan and Area Plan policies. The PDSD Director's approval of a request under this subsection is not, nor shall it be construed as, an endorsement of a Project by PDSD.

D. Review Process

The PDSD shall review SMD Applications and Development Packages pursuant to UDC Section 3.3.3., except that a pre-application conference is required.

1. Pre-Application Conference

Each Applicant shall meet with PDSD staff in a pre-application conference to verify the requirements for Projects utilizing the SMD Zoning Option. The conference is intended to be an opportunity for the Applicant and staff to discuss the proposed Project and provide a preliminary review of the proposal for compliance with SMD development standards. Staff will provide direction as to whether the SMD Application will be

reviewed through the Major or the Minor Design Review procedure (described below) and advise the Applicant of any additional requirements (e.g., demolition review, traffic statement, parking plan) to be included with the SMD Application submittal.

2. Major Design Review

a. Criteria

The Major Design Review procedure is required if a proposal for new development meets any two or more criteria listed in Subsections II.D.2.a.(1) and/or II.D.2.a.(2) below.

- (1) The Project proposal contains structures that are higher than
 - (a) Three (3) stories or thirty-six (36) feet, or
 - (b) Two (2) stories or twenty-five (25) feet if Adjacent to an Affected Residential Property.
- (2) The Project proposal is at any one or more of the following locations:
 - (a) An intersection of two Major Arterial streets.
 - (b) Adjacent to a(n)
 - 1. Affected Residential Property,
 - 2. Eligible, individually listed or Contributing Property, or
 - 3. National Register Historic District.

b. Review and Approval Procedures

Steps required for processing SMD Plans through the Major Design Review process include

- (1) A neighborhood meeting pursuant to UDC Section 3.2.2. that provides notice to all property owners within 400 feet of the subject property and all neighborhood associations within one-quarter mile. A written summary of the meeting must be included with the SMD Application submittal.
- (2) Review by the City Design Professional and recommendation to the PDSD Director.
- (3) Review by the Plans Review Subcommittee ("PRS") of the Tucson-Pima County Historic Commission ("TPCHC"), if applicable, and recommendation to the PDSD Director.

- (4) Review by the SMD Design Review Board ("DRB") and recommendation to the PDSD Director.
- (5) Decision by the PDSD Director pursuant to Subsection II.D.7 below.

c. Minor Development Exemption

Notwithstanding Subsection II.D.2.a., Major Design Review Criteria, a redevelopment proposal that has a site area of 6,000 square feet or less or not visible from a street is exempt from the Major Design Review process and shall proceed through the Minor Design Review. Adaptive Reuse Projects that do not involve physical modifications to the exterior of a structure do not require Major or Minor Design Review and may proceed through PDSD Director approval pursuant to the SMD and UDC Section 3.3.3.

3. Minor Design Review

a. Criteria

The proposed Project does not meet the criteria or is otherwise exempt from the criteria for a Major Design Review in Subsection II.D.2.c above.

b. Review and Approval Procedures

Steps required for processing an SMD Application through the Minor Design Review include

- (1) Mailed notice of proposal in accordance with UDC Section 3.3.4 (100' Notice Procedure).
- (2) Review by the City Design Professional and recommendation to the PDSD Director.
- (3) Decision by the PDSD Director pursuant to Subsection II.D.7 below.

4. SMD Historic Preservation Review

a. Criteria

In addition to (and prior to) review through the Major or Minor Design Review processes as applies in this section, the Tucson-Pima County Historical Commission ("TPCHC") Plans Review Subcommittee ("PRS") shall review any Project that is any one or combination of the following:

- (1) Eligible, individually listed or Contributing Property Projects proposing alterations or additions to an eligible, individually listed or Contributing Property using the SMD Zoning Option.
- (2) Adjacent to an eligible, individually listed or Contributing Property

 Projects proposing new development using the SMD Zoning Option that are Adjacent to a structure meeting any one or more of the following characteristics:
 - (a) Listed or eligible to be listed in the National or Arizona Register of Historic Places, individually or as a Contributing Property.
 - (b) Designated as a City Historic Landmark.
- b. PRS Design Compatibility Review
 - (1) The PRS reviews to ensure consistency with the U.S. Secretary of the Interior's Standards and design compatibility of a proposed Project with the architecture of Adjacent Contributing Properties, including building setbacks, building step-backs, textures, materials, forms and landscaping.
 - (2) Exceptions

The PDSD Director may waive the compatibility requirement of this section under the following circumstances:

- (a) Where the Adjacent lot is vacant.
- (b) If the Adjacent lot is developed with a non-residential building.
- (3) The PRS may continue the hearing on an item only once before making a decision unless the applicant for the Project requests a further continuation. The PRS must make a decision at the conclusion of the hearing.

5. SMD Design Review Board

The SMD DRB has the authority to review for the design criteria listed in Section III (Standards & Guidelines) and Section IV (SMD Subdistricts). The purpose of the SMD DRB is to review all criteria against site and Project constraints and to determine how best to accomplish the goals and intent of the SMD.

- a. The SMD DRB is composed of the existing members of the City's DRB and
 - (1) The City Design Professional.

- (2) One ad hoc member plus one alternate ad hoc member appointed by the neighborhood association for the area in which the proposed Project is located. If the Project site is located in an area that does not have a neighborhood association, the member is appointed by the association nearest the Project site.
- b. The SMD DRB shall use the City's DRB rules of procedure, pursuant to UDC Section 2.2.6.B., to carry out its functions.
- c. SMD DRB Quorum, Voting and Recommendation
 - (1) The Design Professional and ad hoc member are voting members of the SMD DRB. The ad hoc member and alternate may both participate in the design review and deliberations. The alternate ad hoc member may vote on a matter only if serving as a replacement for the regular ad hoc member.
 - (2) Quorum and voting procedures of the SMD DRB is the same as the City's DRB, as defined in UDC Section 2.2.6.B.3.
 - (3) Notwithstanding Subsection II.D.5.c.(2) above, if for any reason a quorum is not obtained for a particular SMD Application for a two-month period, then the Design Professional shall make a recommendation directly to the PDSD Director without consultation with the SMD DRB.
 - (4) The Design Professional may give a recommendation separate from the SMD DRB recommendation in all cases.

d. SMD DRB Review

- (1) All Projects submitted using the SMD Zoning Option and subject to Subsections II.D.2.a. and II.D.4. are reviewed by the SMD DRB for compliance with applicable SMD design standards and requirements (Sections III & IV). If an Applicant is unable to meet the criteria, specifically those that include a "should" or other aspirational language (as opposed to a "shall") statement, the Applicant must justify the reason(s) for not meeting the criteria and explain how the overall goals and intent of the SMD are otherwise being met.
- (2) An Applicant may request a courtesy review by the SMD DRB to receive input on the proposal's features. After the courtesy review, the SMD DRB may continue the hearing on an item only once before making a decision unless the Applicant asks for further continuation. The SMD DRB must make a decision at the conclusion of the meeting.

6. Review by the Design Professional

- a. Prior to the SMD DRB meeting, either during the pre-application meeting with staff or at a separate meeting, the Applicant must meet with the Design Professional to discuss the Project and its compliance with the SMD and applicable design standards and requirements.
- b. The Design Professional must provide a written report to the Applicant, the SMD DRB members and the PDSD Director at least five (5) business days before the scheduled SMD DRB meeting. The report shall contain
 - (1) A listing and description of the recommendations and any other issues of concern raised by staff at the pre-application meeting and the SMD DRB courtesy review, if applicable.
 - (2) A statement describing how the proposal complies with each of the applicable design standards.
 - (3) Recommendations on any modifications to the Project needed to bring it into compliance with the design standards.
 - (4) The Design Professional's recommendation to the Director may also include comments on other aspects of the Project, such as façade treatment, building colors, compatibility with Adjacent properties and other design elements.

7. PDSD Director's Notice of Decision

- a. Recommendations from the SMD DRB, PRS and Design Professional are advisory to the PDSD Director. The PDSD Director makes the final decision on a Project's compliance with the SMD's applicable requirements and standards.
- b. The SMD DRB, PRS and the Design Professional may recommend special conditions, and the PDSD Director may add special conditions to an approval pursuant to Subsection II.D.7.a., above, to ensure compliance with the intent of the SMD and to address safety issues.
- c. Special conditions may include mitigation standards or plans based on the scale, setting and intensity of the proposed Project on a case-by-case basis. Examples of such plans may include, but are not limited to, vehicular reduction plan, traffic impact analysis and noise mitigation plan.

8. Final Approval

The PDSD Director must issue a Notice of Decision within ten (10) business days after receiving final recommendations from the SMD DRB, PRS and the Design Professional, pursuant to Subsection II.D.7.

9. Appeals

a. Major Design Review

Appeals of the PDSD Director's decision for Projects reviewed pursuant to the Major Design Review process may be made by a party of record and must be filed in writing with PDSD within ten (10) business days of the date of the decision. Appeals are heard in accordance with UDC Section 3.9.2., Mayor and Council Appeal Procedure.

b. Minor Design Review

Appeals of the PDSD Director's decision for Projects reviewed pursuant to the Minor Design Review Process may be made by a party of record and must be filed in writing with PDSD within ten (10) business days of the date of the decision. Appeals are heard in accordance with UDC Section 3.10.2., Board of Adjustment Appeals Procedure.

10. Design Professional Review of Building Plans

Prior to the issuance of a building permit for Projects utilizing the SMD Zoning Option, the Design Professional shall review the Development Package and the building plans for compliance with the approved SMD Application.

11. Amendments

An amendment or revision to an approved SMD Application is subject to Design Professional review. If the Design Professional, at his sole discretion, determines that the revision constitutes a major change, the same procedure as the initial approval would apply.

12. Development Review Fees

The development review fees shall be reduced by fifty (50) percent for the Adaptive Reuse of an existing building described in Subsection III.A, Definitions.

E. Urban Design Best Practices

In order to accommodate creative solutions to design and development, the PDSD Director may approve alternatives to the design standards and development regulations determined by the PDSD Director to be consistent with "urban design best practices." For the purposes of the SMD, "urban design best practices" may include, but are not limited to, design studies endorsed by the City; design approaches recommended by the Design Professional; adopted urban design standards for a downtown or transition area in a city of comparable size; standards or books written by urban design experts or endorsed by a professional organization, such as the American Institute of Architects or the American Planning Association, addressing downtown or transition area development; or any comparable report, study or standards recommended by the City's Design Professional and approved by the PDSD Director.

For both new Projects and Adaptive Reuse Projects, the applicant may propose alternative compliance to the strict application of design standards and guidelines, such that the alternative

- 1. Achieves the intent of the subject design standard to the same or better degree than the subject standard.
- 2. Achieves the mixed-use goals and policies of the SMD to the same or better degree than the subject standard.
- 3. Results in equivalent or better benefits to the community than strict compliance with the subject standard.

III. Standards & Guidelines

The general standards and guidelines in this Section apply to all Projects utilizing the SMD Zoning Option.

A. Definitions

Terms defined in the UDC shall have the same meaning when used in the SMD unless defined differently in this Subsection. The following terms shall have the meanings given below.

- 1. Acre. As defined in UDC Section 11.4.2.
- 2. Adaptive Reuse. The process of reusing an existing structure for a purpose other than for which it was built or designed. To qualify for Adaptive Reuse incentives herein, a Project must include a change of occupancy, change in use, interior modifications and/or exterior modifications that incorporates and retains the existing structure.
- 3. **Adjacent.** As defined in UDC Section 11.4.2, related to Optional Zoning Sub-Districts, including items A-D.
- 4. **Affected Residential Property**. An existing detached single-family or duplex dwelling that is Adjacent to an SMD Project.
- 5. Affordable Housing Unit. A dwelling unit committed for a minimum term as affordable, through covenants or restrictions, to households with incomes at 80 percent or less of the area median income ("AMI") for a family, as defined by the United States Department of Housing and Urban Development, for the City; and where housing costs (rents, mortgages, utilities and condo, homeowners or other association fees) do not exceed thirty (30) percent of a family's income as verified on an annual basis.
- 6. **Bicycle Share**. A service in which bicycles are made available for shared use to individuals on a short-term basis, either for a rental price or free, and parked or stored in a short-term bicycle parking facility. Includes investment and/or partnership with TuGo Bike Share or other current City docked Bike Share system.
- 7. **Car Share**. A short-term vehicle rental service that makes cars available to people on a pay-per-use basis. This service may also be provided as an amenity to residents of multi-family residential or Mixed-Use Development. Members have access to a common fleet of vehicles on an as-needed basis, gaining most of the benefits of a private car without the costs and responsibilities of ownership.
- 8. **Density.** As defined in UDC Section 11.4.5.

- 9. **Last-Mile Delivery**. The movement of goods from the final transportation center or sorting facility to the delivery destination. The final delivery destination is typically a personal residence or business.
- 10. **Mobility Hubs**. Places of connectivity where different modes of travel walking, biking, transit and shared mobility converge. They are best suited near transit stops and where there is a concentration of employment, housing, shopping and/or recreation. They provide an integrated suite of mobility services, amenities and technologies to bridge the distance between transit stops and an individual's origin or destination.
- 11. **Mixed-Use Development**. Development that blends two or more residential, commercial, cultural, institutional and/or industrial uses. Mixed use is one of the ten principles of Smart Growth, a planning strategy that seeks to foster community design and development that serves the economy, community, public health and the environment. The mix of uses may be vertical (within the same building) or horizontal (single-use buildings on same parcel).
- 12. **Open Space**. Outdoor public, semi-public or private gathering places that foster social interaction within the community. Examples include parks, plazas, outdoor patios at restaurants and coffeeshops, roof gardens, balconies and landscaped seating amenities.
- 13. **Pick-Up Lane**. Drive-up lane at a restaurant or retail establishment that allows customers who have placed orders in advance via phone, online, through a mobile application or other means to receive their orders at a pick-up window. Unlike a traditional drive through, a Pick-Up Lane does not include a menu board or microphone.
- 14. RAC. Number of residences per Acre.
- 15. **Vehicular Pick-Up/Drop-Off Area**. Designated area for vehicles utilized for ride hailing services (means of transportation in which the user of the service can digitally request transportation) or delivery services.
- 16. **Pedestrian Passthrough**. A feature providing unrestricted public pedestrian access through a building or structure or between buildings or structures.
- 17. **Project**. A land area consisting of one or more parcels designated for development, which involves any human-caused change to improved or unimproved land that requires a permit or approval from the City, including but not limited to, new construction or modifications to an existing structure(s), grading, paving, excavation or filling.
- 18. **Public Open Space**. Open Spaces that foster social interaction within the community and are accessible to the public for use. Examples include parks, plazas, outdoor patios

and landscaped seating amenities Adjacent to pedestrian paths and within Mobility Hubs. Public Open Space is a portion of, and included within, the calculations for the total required Open Space.

- 19. **Shared Parking**. Shared parking is publicly and/or privately-owned parking that is used by two (2) or more separate land uses on the same property or on two (2) or more different properties without conflict. The success of Shared Parking depends on the specific uses on site and works best when Adjacent land uses have different peakactivity periods.
- 20. **Transit-Oriented Development**. A development pattern that is characterized by a mix of uses where buildings and uses cater to the pedestrian accessing the area via alternate modes of transportation. It typically incorporates compact development and dense activity centers within easy walking distance of transit stops. It generally includes a mix of residential, employment and shopping opportunities designed for transit riders, cyclists and pedestrians.
- 21. **Transit-Supportive Plaza.** A Public Open Space amenity located and designed in coordination with DTM that incorporates an enhanced transit stop with a shelter within a Project.

B. Land Use

1. Permitted Uses.

Table III.B.1, below, indicates all the permitted uses within the SMD. UDC Section 4.9 (Use-Specific Standards) shall not apply. The PDSD Director may permit any use not specifically listed in the table below if determined to be similar in nature to other permitted uses within a specific Subdistrict.

Uses marked with "X" are permitted within the indicated Subdistrict/Subarea. Uses marked with "X®" are not permitted on properties designated "Restricted Uses" as shown on Figure III.B: Mid-Century Land Use.

¹ The Sam Hughes Neighborhood Plan may need to be updated to support the development of certain uses marked as permitted within Table III.B.1. Consultation with PDSD staff is recommended.

Table III.B.1: Permitted Uses

Land Use	Park	Euclid	Bungalow	Kino North	Kino South	Mid- Century
Adult Activities Use Group (no uses from	this Use Gr	oup are peri	mitted within th		333	
Agricultural Use Group				,		
Community Garden	Χ	Х	Х	Χ	Х	Х
Urban Farm		Х			Х	
Civic Use Group						
Civic Assembly	Χ	Х	Х	Χ	Х	Х
Cultural Use	Χ	Х	Х	Χ	Х	Х
Educational Use	Χ	Х	Х	Χ	Х	Х
Membership Organization	Χ	Х	Х	Χ	Х	Х
Postal Service	Χ	Х	Х	Χ	Х	Х
Protective Service	Χ	Х	Х	Χ	Х	Х
Religious Use	Χ	Х	Х	Χ	Х	Х
Commercial Services Use Group						
Administrative and Professional Office	Χ	Х	Х	Χ	Х	Х
Alcoholic Beverage Service	Χ	Х	Х	Χ	Х	Χ®
Animal Service, provided all activity						
occurs within an enclosed building	Χ	Χ	Χ	Χ	χ^2	Χ®
Artisan Residence	Χ	Χ	Х	Χ	Х	Χ
Automotive – Minor, Service & Repair		Χ			Х	
Buildings & Grounds Maintenance					Х	
Commercial Recreation		Х		Χ	Х	Χ
Construction Service					Х	
Day Care	Χ	Х	Х	Χ	Х	Х
Entertainment, except circuses,						
carnivals and tent shows		Χ	Χ	Χ	X	X®
Financial Service, except non-						
chartered financial institutions, such						
as check cashing and payday loan						
businesses	Χ	Χ	Χ	Χ	Χ	X®
Food Service, including catering						
services, except soup kitchens ³	Χ	X	X	Χ	Χ	X®
Funeral Service		Χ			Х	X®
Medical Service – Extended						
Healthcare		Χ			Χ	X
Mobility Hub	Χ	Х	Х	Χ	Χ	Χ®

² Outdoor activities are permitted as long as they are conducted a minimum of 200 feet from any Affected Residential Property.

³ Outdoor dining located in Adjacent Right-of-Way is permitted, subject to the user obtaining and maintaining the requisite license or easement from the Right-of-Way owner.

	5 1			Kino	Kino	Mid-
Land Use	Park	Euclid	Bungalow	North	South	Century
Parking	Χ	Х	Х	Χ	Х	Χ®
Personal Service	Χ	Χ	Х	Χ	Х	X®
Research and Product Development	Х	Χ	Х	Χ	Х	X4 <u>B</u>
Technical Service	Х	Х	Х	Χ	Х	Χ®
Trade Service and Repair, Minor	Х	Х	Х	Χ	Х	Χ®
Transportation Service – Land						
Carrier ⁵		X		Χ	X	
Travelers' Accommodation, Lodging	Χ	Х	Х	Χ	Х	X®
Industrial Use Group		•				
Craftwork		Х	X ⁶		Х	X. 8.46
General Manufacturing		Х			Х	
Motion Picture Industry		Х			Х	
Perishable Goods Manufacturing ⁷	Х	Х	Х	Χ	Х	X®
Precision Manufacturing		Х			Х	
Processing & Cleaning		Χ			Х	
Salvaging & Recycling ⁸					Х	
Recreation Use Group		•				
Open Space	Χ	Х	Х	Χ	Х	Х
Parks and Recreation	Х	Х	Х	Χ	Х	Х
Residential Use Group						•
Family Dwelling, limited to Duplex						
and Multifamily Development	Χ	X	X	Χ		X
Group Dwelling		Х		Χ		
Residential Care Services, limited to						
Adult Care Service	Χ	X	Χ	Χ	Х	X
Retail Trade Use Group						
Construction Material Sales		Х			Х	
Food and Beverage Sales	Χ	Х	Х	Χ	Х	X®
General Merchandise Sales ⁹	Χ	Χ	Х	Χ	Х	X®

⁴ Activities that include storage of hazardous materials and/or require a permit from Arizona Department of Environmental Quality ("ADEQ") are not permitted.

⁵ Includes Last Mile Delivery.

⁶ Products manufactured on site, in addition to potential off-site sales, shall be sold at retail within the Project.

⁷ Manufacturing of fish or meat products, sauerkraut, sugar beets, vinegar and yeast and the rendering or refining of fats and oils shall not be permitted. Slaughterhouses, meat packing plants, fertilizer yards and plats for the reduction of animal matter is not permitted.

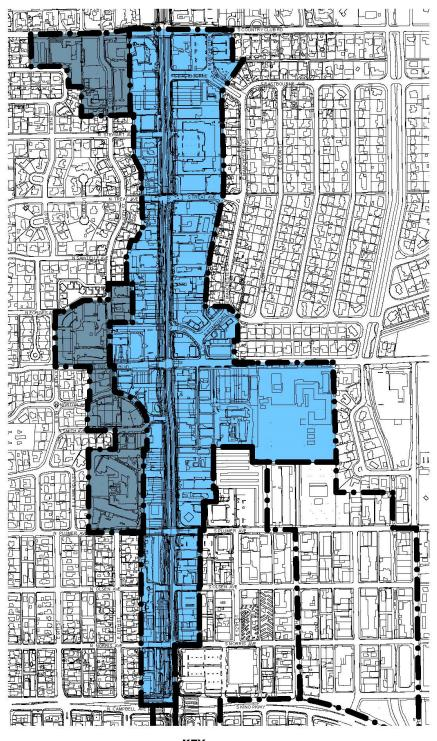
⁸ All activities and storage shall occur within an enclosed building. Junkyards, salvaging of motorized vehicles, such as cars, trucks, airplanes and similar vehicles; salvaging of hazardous materials; and landfills are not permitted.

⁹ Display or storage of fertilizer, manure or other odorous material is not permitted. Large Retail Establishments are not permitted.

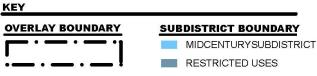
	Park	Euclid	Bungalow	Kino	Kino	Mid-
Land Use	raik	Eucliu	Burigatow	North	South	Century
Medical Marijuana Dispensary ¹⁰	Χ	Х	Х	Χ	Χ	Χ®
Vehicle Rental and Sales, limited to						
Care Share and rental of						
automobiles, vans and non-						
commercial trucks	Χ	Χ	Χ	Χ	Χ	Χ®
Storage Use Group						
Commercial Storage		Χ			Χ	
Personal Storage		Χ			Χ	
Wholesaling Use Group						
Business Supply & Equipment						
Wholesaling		Χ			Χ	
Food & Beverage Wholesaling		Х			Χ	

¹⁰ Medical Marijuana Dispensary is only permitted subject to UDC and other City regulations. If recreational marijuana use is approved by voters, recreational marijuana dispensaries will be permitted in all Subdistricts of the SMD, subject to the City's adopted regulations and policies.

Figure III.B: Mid-Century Land Use



SUNSHINE MILE DISTRICT MID-CENTURY SUBDISTRICT



4. Accessory Uses and Structures

a. Accessory uses are permitted for the use groups in the manner provided in the UDC.

b. Drive-Through Lanes

- (1) Existing Drive-Through Lanes, including those that need to be relocated or reconfigured as a result of the Broadway Project, shall continue to be permitted throughout the SMD.
- (2) No new Drive-Through Lanes shall be permitted within the SMD, except as an accessory use to Financial Service uses and only when reasonable vehicular access is provided in a manner designed to minimize conflicts with pedestrian circulation.
- (3) Pick-Up Lanes are permitted throughout the SMD.
- c. Renewable Energy Generation, limited to solar power generation, is permitted as an accessory use.
- d. Home occupations are permitted as accessory uses to Family Dwelling uses.

C. Affordable Housing

1. Purpose & Applicability

To encourage the provision of housing for low- to moderate-income, disabled and elderly residents, incentives are offered in exchange for the incorporation of Affordable Housing Units into a Project. To be eligible for these incentives, the following criteria must be met:

- a. Only Projects with a minimum of ten (10) dwelling units, or Projects adding at least ten (10) dwelling units to an existing Project, shall be eligible for a density bonus.
- b. All of the Affordable Housing Units shall be located within a single Project.
- c. Affordable Housing Units shall be incorporated throughout the Project and shall not be distinguishable in any manner from market-rate units, including square footage, access to amenities, location, grouping, or exterior design.
- d. At least fifteen (15) percent of the total number of dwelling units in the Project shall be Affordable Housing Units for households earning 80 percent of AMI or less. (Fractions are rounded up or down to the nearest whole number.)

Example: If 200 dwelling units are proposed, at least thirty (30) of those units shall be affordable to households earning an average of 80 percent AMI or less.

2. Density Bonus

A Project shall qualify for a density increase over the otherwise maximum allowable residential density pursuant to applicable SMD Subdistrict development standards in Section IV.

- a. Multi-Family Residential for Rent/Lease
 - (1) Density Bonus
 - (a) A Project shall qualify for a twenty-five (25) percent density bonus multiplied by the total number of units (excluding the 15 percent Affordable Housing Units) if the multi-family residential Project sets aside fifteen (15) percent of the dwelling units as affordable to households earning an average of 80 percent AMI or less.
 - (b) A Project shall qualify for a thirty-five (35) percent density bonus multiplied by the total number of units (excluding the 15 percent Affordable Housing Units) if the Project meets the above set-aside requirement and is located within 650 feet of a Mobility Hub or transit stop.
 - (c) These density bonuses may not be used in addition to the density increase incentive offered in Section III.H.6.b.(3). (Mobility Hubs).
 - (2) The term of affordability for these units is fifty (50) years from C of O.
- b. For-Sale Condominiums
 - (1) A Project shall qualify for a fifteen (15) percent density bonus if the for-sale condominium Project sets aside fifteen (15) percent of the dwelling units as affordable to households earning an average of 80 percent AMI or less.
 - (2) The term of affordability for these units is thirty (30) years from C of O.
- 3. The Project developer or manager shall provide an annual report to the Housing and Community Development Department ("HCD") Director verifying the units qualify as Affordable Housing Units. The report shall identify the income of persons residing in the Affordable Housing Units and the housing costs, including rents, mortgages, utilities and association fees being charged, and any other relevant information requested by the HCD Director to verify the Project is being utilized for affordable housing.

- 4. Compliance measures can be required at the time of approval, including but not limited to contracts, restrictive covenants, deed restrictions and stipulated penalties.
- 5. Except as otherwise noted, Projects using the Affordable Housing Density Bonus shall comply with the requirements of the SMD Subdistrict in which it is located.

D. Streetscape Design

Streetscape design will comply with the street design standards in the UDC Technical Standards Manual and the Street Design Guide as adopted and amended in the future, except for modifications approved in coordination with the City Department of Transportation and Mobility ("DTM") on a case-by-case basis. Projects shall be pedestrian-oriented and comply with the following standards:

- 1. New construction shall have architectural elements/details at the first two floor levels.
- 2. Front doors shall be visible or identifiable from the street and visually highlighted by graphics, lighting, or similar features.
- 3. Uses, such as Commercial Services or Retail Trade uses that encourage street level pedestrian activity, are preferred on the first floor of a structure of a multistory building.
- 4. Construction and maintenance of sidewalks must be done in compliance with the City policies. Existing sidewalk widths shall be maintained so as to provide effective, accessible, connectivity to adjoining properties. Sidewalks may be widened to accommodate a Project's design characteristics. Where no sidewalks exist, sidewalks shall be provided. Outdoor seating is encouraged where possible and when it can be accomplished in accordance with local ordinances.
- 5. To the extent possible, Projects shall provide lateral pedestrian connections (access from side or rear of building) to Adjacent neighborhoods.
- 6. Perimeter yard requirements may be reduced or waived if the PDSD Director determines that the request is consistent with the Major Streets and Routes ("MS&R") Plan. The DTM Director may modify the MS&R setback if there is adequate sight visibility, no traffic safety issue is created. and the setback does not create a future roadway expansion problem.

E. Shade

Except as provided below, shade shall be provided for at least fifty (50) percent of all sidewalks and pedestrian access paths as measured at 2:00 p.m. on June 21 when the sun is 82 degrees above the horizon. Shade may be provided by trees, arcades, canopies, or shade structures provided their location and design characteristics are compatible with the historic and design context of the street and the architectural integrity of the building. The use of plantings and shade structures in the City Right-of-Way is permitted to meet this standard with the approval of DTM. The shade provided by a building may serve to meet this standard.

The PDSD Director may approve an SMD Application providing less than fifty (50) percent shade where compliance is not feasible due to a Project site's location and/or building orientation, and the Applicant has made a reasonable attempt to comply with this standard.

If a building is proposed that is over three (3) stories in height and Adjacent to an Affected Residential Property, the PDSD Director may require a shade study to determine whether shadow will be cast on the Affected Residential Property in a manner that would inhibit existing solar energy panels and/or affect future solar energy installation. If required, the shade study shall be reviewed by the City's Design Professional and the SMD DRB with the applicant to mitigate the effect on solar, and such mitigation will be part of the recommendations to the PDSD director.

F. Development Transition Standards

The purpose of the Development Transition Standards is to mitigate excessive visual, noise, odor, vibration intrusion and other similar public health, privacy and safety concerns that may be created by the proposed Project.

1. Privacy Mitigation

Privacy mitigation measures, such as the incorporation of vegetative or other screening or siting elements, walls, siting of buildings, balconies or windows, or other design strategies shall be incorporated into a Project to reduce views towards an Affected Residential Property.

2. Screening

Buffers and/or screening consistent with the purpose of this section shall be provided between a Project and an Affected Residential Property and shall include features such as, but not limited to, landscaping, walls and architecturally decorative features.

3. Mitigation of Service Areas

Service areas shall be mitigated to reduce the noise and view of the service features, reduce the emission of offensive odors to owners or occupants of Adjacent properties, prevent a nuisance or hazard beyond the property lines of the Project site and prevent vibrations that are discernible beyond the property lines of the Project site.

- a. Service areas for items such as backflow preventers and generators (but excluding meters) shall be grouped in a joint area and located away from public view.
- b. Potential nuisance or noisy areas shall be oriented away from Affected Residential Properties, such as placing service areas for loading and garbage disposal between the Project's buildings, behind opaque barriers, or by using architectural or landscaping treatments that effectively reduce nuisance impacts from service areas. Off-street loading and solid waste disposal areas within a Project shall be shared when feasible.
- c. Off-street loading zone standards may be reduced or waived if PDSD and DTM determine that no traffic safety issue is created, and the loading zone is screened as deemed appropriate.
- d. On-site refuse collection container standards governing access, type and location may be modified if the Environmental Services Department determines that no public health or traffic safety issue is created.
- e. Loading docks and trash and recycling containers may not be located along the street frontage and may not be visible from the street.
- f. Architectural elements, such as landscaping, should be incorporated into properties fronting alleys to screen utility service activities

4. Mitigation of Parking Facilities

Where the site has parking facilities or areas with noise and outdoor lighting features, the areas shall be screened from Affected Residential Property by a combination of a wall or opaque non-chain link fence with a vegetative hedge or a row of trees that shall be dense enough to screen views onto the Project site. An alternative treatment may be used, such as using architectural or landscaping treatments that effectively reduce nuisance impacts from parking facilities and other areas.

G. Pedestrian Circulation

- 1. Pedestrian plazas shall be located Adjacent to or visible from sidewalks and/or pedestrian circulation in the Right-of-Way.
- 2. Existing sidewalk widths shall be maintained as a minimum width, where practicable, so as to provide effective, accessible connectivity to adjoining properties. Where no sidewalks exist, sidewalks shall be provided.
- 3. Outdoor seating, dining areas, public art and landscaping may be located
 - a. in the sidewalk area when it can be accomplished in accordance with local ordinances.
 - b. in the Right-of-Way (subject to the owner/operator obtaining and maintaining the requisite license or easement from the Right-of-Way owner and in coordination with DTM).
- 4. Sidewalks required by Development Standard 2-08.40 are not required inside parking structures.
- 5. Project uses that generate the highest pedestrian traffic should be located on enhanced corners and provide
 - a. a primary entrance that faces both streets and serves the greatest number of occupants.
 - b. additional building articulation that emphasizes the corner and promotes activity.
- 6. On Broadway Boulevard, the area between the sidewalk and the building may be used for landscaping, open space or outdoor amenities, but not for parking.
- 7. Mid-Block Pedestrian Passthroughs

For Projects that propose to develop an entire block, at least one Pedestrian Passthrough shall be provided, as follows:

- a. Mid-block Pedestrian Passthroughs shall be lighted and designed to be safe and visually interesting for pedestrians and incorporate such features as display windows or artwork.
- b. Mid-block Pedestrian Passthroughs shall be designed so they cannot be enclosed or locked.
- c. The Pedestrian Passthrough should be used to connect separate buildings, or link customer parking to the front of buildings. Alternatives to Pedestrian Passthroughs

that create connectivity between public entrances to the Project and abutting sidewalks may be allowed as long as no safety hazard is created.

8. Alleyway Activation & Pedestrian Access

Development in the SMD is intended to produce and support an active, secure and comfortable pedestrian environment. Alleys and Pedestrian Passthroughs are opportunities for a great place to walk and other active uses, such as spillover activities from the ground level uses. Property fronting alleys and pedestrian lanes should have interesting treatments, such as landscaping and wall art.

- Uses such as outdoor dining, retail sales and display and art display should be located on the ground floor to allow these uses to spill out into alleys and Pedestrian Passthroughs.
- b. All first-floor uses should be directly accessible to the public from adjoining alleys and Pedestrian Passthroughs, with care taken to avoid conflict with pedestrian movement in the alley or Pedestrian Passthrough.
- c. All doors adjoining alleys or Pedestrian Passthroughs shall provide signage identifying the first-floor business(es) to attract visitors and add visual impact and color to the alley or Pedestrian Passthrough.
- d. Uses such as community gardens and public plazas should be developed in or Adjacent to alleys and Pedestrian Passthroughs to enhance public life by providing intimate public gathering spaces for special events, rest and relaxation or people watching. Design details for such spaces should include formal seating to create "places to pause" and informal seating that is integrated into the design of the public space, such as planter boxes or sculpture bases at chair height.
- e. Wayfinding signage shall be installed, where appropriate, to raise awareness that alleys and Pedestrian Passthroughs exist and that these spaces provide additional retail and recreation opportunities. The signage should also indicate that they provide convenient shortcuts and increased connectivity in commercial areas.
- f. Public art is encouraged in all available space. Special emphasis should be placed on creating terminating views that provide visual cues to users that these spaces are intended to be active and friendly. Public art will be reviewed as part of the SMD DRB design review process to ensure the proposed art is safe and appropriate to the setting.
- g. Pedestrian scale lighting shall be added where feasible:

- (1) Architectural and accent lighting should be incorporated to provide visual interest.
- (2) Surface lighting of building facades and edges in alleys and Pedestrian Passthroughs should be provided to ensure better visibility and security.
- (3) Special festive lighting may be provided in alleyways to complement street lighting and to illuminate "frontage" on the alleyway.

H. Mobility & Parking

The Transit-Oriented Development goal of the SMD is reflected in requirements that accommodate motor vehicle use and simultaneously encourage bicycle/pedestrian circulation, transit use and shared or on-street parking. In addition, it is expected that alternative modes, like biking and ridesharing, will become more prominent as people's relationships with their vehicles continue to evolve.

This Subsection III.H. supersedes vehicular and bicycle parking provisions in UDC Section 7, except as noted.

- 1. Vehicular Parking Requirements
 - a. Parking may be provided by one or more of the following options:
 - (1) On-site.
 - (2) Off-site in the following locations:
 - (a) Within the Park/Euclid and Kino Subdistricts <u>if available</u> on Adjacent public streets <u>when and</u> located within 650 feet of the Project site, excluding areas covered by the Neighborhood Parking Program and subject to approval by DTM. A parking study may be required; and/or
 - (b) Within the Bungalow and Mid-Century Subdistricts <u>if available</u> on Adjacent public streets <u>when-and</u> located within 300 feet of the Project site, excluding areas covered by the Neighborhood Parking Program and subject to approval by DTM. A parking study may be required; and/or
 - (c) A parking lot or structure within 650 feet of the Project site through a Shared Parking agreement with the City or a third party.
 - b. The requirements of this Subsection do not apply to property developed primarily for Parking use.

- c. Vehicular parking shall be provided in accordance with UDC parking ratios, except for those uses indicated in Table III.H.1, below.
- d. In Mixed-Use Developments where no more than fifty (50) percent of the GFA is dedicated to Alcoholic Beverage and Food Services, parking may be provided at a ratio of one (1) space/500 sq. ft. GFA.
- e. An Individual Parking Plan ("IPP") based on best practices may be submitted when the actual uses are determined and for any combination of permitted uses within the SMD. The IPP may include vehicular parking reductions based on Shared Parking, mode split, peak-use times, etc.
- f. Tandem Parking for motor vehicles is allowed for valet parking, Car Share parking and assigned/reserved private spaces for residential uses within a Mixed-Use Development.

Table III.H.1: Vehicular Parking Requirements

Land Use	Vehicular Parking Required			
Commercial Services Use Group				
Administrative and Professional Office	1 space per 500 sq. ft. GFA			
Alcoholic Beverage Service	1 space per 200 sq. ft. public seating area including outdoor seating, collectively up to 3,000 sq. ft.			
Food Service	1 space per 300 sq. ft. public seating area including outdoor seating, collectively up to 3,000 sq. ft.			
Medical Service, Outpatient	1 space per 300 sq. ft. GFA			
Research and Product Development	1 space per 500 sq. ft. GFA			
Travelers' Accommodation, Lodging	1 space/room			
Trade Service & Repair, Minor	1 space per 400 sq. ft. GFA			
Retail Trade Use Group				
All Retail/Sales	1 space per 500 sq. ft. GFA up to 3,000 sq. ft.			
Residential Use Group				
All Residential	1 space/dwelling unit			
Industrial Use Group				
All Industrial	1 space per 1,500 sq. ft. GFA			

2. Vehicular Parking Reductions

a. Parking Reduction Options

Projects within the SMD may take advantage of various parking reductions, as provided in Table III.H.2, and parking reduction options may be combined. Early outreach with DTM is encouraged to discuss parking requirements and options.

Table III.H.2: Vehicular Parking Reductions

Option	Reduction
Adaptive Reuse to nonresidential uses of an eligible, individually listed or Contributing Property	No parking required for uses with parking ratio of fewer than one (1) space/300 sq. ft.
Affordable Housing	Sixty-two (62) percent reduction for units designated for Affordable Housing
Car Share	For every Car Share space provided, the required number of vehicular parking spaces may be reduced by two (2). (See Subsection III.H.2.b(1) for design considerations for Car Share.)
Vehicular Pick-Up/Drop-Off Area	For each twenty-five (25) linear feet of designated Pick-Up/Drop-Off space provided, the required number of vehicular parking spaces may be reduced by four (4). (See Subsection III.H.2.b(2) for design considerations for Vehicular Pick-Up/Drop-Off Area.)
Proximity to Transit	Twenty (20) percent reduction if Project is within 650 feet of a transit stop
Shared Parking Agreement	Determined based on agreement.
Individual Parking Plan	Determined based on IPP justification (not subject to maximum reduction). In cooperation with DTM, additional parking reductions may be granted when a Project includes features, such as, but not limited to, Mixed-Use Development, a Mobility Hub, a Transit-Supportive Plaza and/or Universal Transit Passes.

b. Demand Reduction Programs

- (1) Car Share
 - (a) The number of Car Share spaces provided should be based on the combined number of residential units and/or employees, as follows:
 - 0-49 residential units and/or employees = one (1) space
 - 50-200 residential units and/or employees = two (2) spaces
 - Over 200 residential units and/or employees = one (1) additional space for each 100 additional residential units and/or employees.
 - (b) At the election of the Property owner, the Car Share spaces may be provided
 - on the Property, or
 - on another off-street site within 650 feet of the Property.
 - (c) Location of Car Share space(s)
 - the parking areas of the building shall be designed in a manner that will make the Car Share parking spaces accessible to non-resident subscribers from outside the building as well as building residents.
 - locations of Car Share parking spaces shall be approved by PDSD and DTM through the Development Package review process.
- (2) Vehicular Pick-Up/Drop-Off Area

Vehicular Pick-Up/Drop-Off Area should be provided as follows:

- 0-100 residential units and/or employees = fifty (50) linear feet of Pick-Up/Drop-Off Area
- an additional twenty-five (25) linear feet of Pick-Up/Drop-Off Area for every 100 residential units and/or employees

3. Shared Parking

a. Shared Parking Study

To promote an overall reduction in parking, the use of Shared Parking is promoted when two (2) or more separate land uses on the same property or on separate properties have staggered peak parking demands. A parking demand study prepared by the Applicant shall provide information and

evidence about the anticipated parking demand at peak times during a day and the distance relationship between available Shared Parking spaces and the specific uses served.

b. Shared Parking and Cross Access Agreements

Where Shared Parking is provided, a Shared Parking and cross access agreement between the cooperating property owners shall be submitted to the PDSD Director and recorded prior to issuance of a building permit. This agreement must be recorded as a deed restriction on both properties and cannot be modified or revoked without the consent of the PDSD Director. If any requirements for Shared Parking are violated, the affected property owners must provide a remedy satisfactory to the PDSD Director or provide the full amount of required parking for each use.

4. Parking Structures

- a. If off-street parking is provided in a structure (above or below grade) that is integrated into the design of a building containing a principal use, the maximum building height may be increased by twenty-four (24) feet, subject to design review. This cannot be used in addition to the height increase incentive offered in Section III.H.6. (Mobility Hubs).
- b. Parking structures shall be designed so that parked vehicles are screened from view at street level, through incorporation of design elements including, but not limited to, landscaping, pedestrian arcades, opaque barriers, occupied space, or display space.
- c. Parking structures shall install one electric vehicle charging space for every 100 vehicular parking spaces provided.
- d. Buildings containing Parking Structures shall comply with the following requirements:
 - (1) The ground floor of Parking Structures facing Broadway Boulevard, excluding driveways and pedestrian entrances, shall be built for uses other than parking and circulation, consistent with the required architectural articulation standards.
 - (2) Any portion of the parking garage visible from the Right-of-Way shall be screened with material and designed consistent with the primary building design.

- (3) Lighting within the parking structure shall provide for safety and security and shall be integrated into the architectural character of the building design. No light bulbs shall be directly visible from outside the parking structure, and light spillage out of the parking structure shall be controlled according to urban design best practices. All lighting shall be provided in compliance with the City of Tucson/Pima County Outdoor Lighting Code.
- (4) The internal circulation to and within the garage shall be convenient, safe, and clearly identified for both pedestrian and vehicular traffic, including appropriate signage for and placement of elevator and stair cores.

5. Bicycle Parking

- a. Short-Term Bicycle Parking
 - (1) Residential: Minimum of 0.3 spaces per Dwelling Unit or three (3), whichever is greater.
 - (2) Non-Residential: Minimum of two (2) spaces or one (1) per 5,000 square feet of GFA, whichever is greater.
- e. Long-Term Bicycle Parking
 - (1) Residential: Long-term bicycle parking shall be provided per UDC Section 7.4.8.
 - (2) Office uses with GFA 6,000 square feet or greater: Minimum of one (1) space per 6,000 square feet of GFA.

f. Bike Share

- (1) A Bike Share station/program in compliance with DTM's Bike Share program may be used as part of the IPP to meet the requirements of Subsection III.I.6.a., above. Not more than twenty-five (25) percent of the required bike parking for the Property can be met with Bike Share installations.
- (2) If a proposed system is docked, it must be integrated with the TuGo Bike Share or then-current City docked Bike Share system.
- (3) Siting must be coordinated and approved by DTM.

6. Mobility Hubs

Mobility Hubs are best suited near transit stops and where there is a concentration of employment, residential, commercial and/or entertainment uses.

- a. The provision of Mobility Hubs may result through public/private partnerships and may include, but are not limited to, such features as:
 - (1) Transit Features
 - Transit stop and/or transit stop amenities (e.g., shaded bench, artwork, etc.)
 - Electric vehicle ("EV") charging stations and smart parking
 - Car Share parking
 - Vehicular Pick-Up/Drop-Off Area
 - Scooter Share/Rental
 - Bicycle Share/Rental
 - Bicycle parking
 - Secure bicycle storage
 - Bicycle valet service
 - Personal bicycle/scooter repair services
 - Other transit features, as approved by DTM

(2) Amenity Features

- Wayfinding signage with directions to key destinations
- Fare Vending Machine
- Transit Schedule Kiosk
- Package delivery ("last-mile delivery" and smart lockers)
- Open space
- Space for farmer's markets, artisan vendors, food trucks or similar gathering opportunities
- Personal locker space
- Free Wi-Fi
- Mobile Device Charging Ports
- Public Restrooms
- Water Fountains
- Other amenities, as approved by DTM
- b. A Project that elects to incorporate a Mobility Hub into its design may take advantage of the following development incentives:

- (1) Reduction in required vehicular parking by fifty (50) percent.
- (2) Height increase of twenty-four (24) feet. This cannot be used in addition to the height increase incentive offered in Section III.H.4. (Parking Structures).
- (3) Density increase of twenty (20) percent. This density bonus may not be used in addition to the density increase incentive offered in Section III.C.2.a(1). (Affordable Housing).
- (4) Waiver of Open Space requirements.

c. Development Incentives

- (1) To qualify for two (2) of the development incentives listed in Subsection III.H.6.b, above, the Mobility Hub shall include at least four (4) of the Transit Features listed in Subsection III.H.6.a(1) and one (1) of the Amenity Features listed in Subsection III.H.6.a(2).
- (2) To qualify for three (3) of the development incentives listed in Subsection III.H.6.b, above, the Mobility Hub shall include at least five (5) of the Transit Features listed in Subsection III.H.6.a(1) and two (2) of the Amenity Features listed in Subsection III.H.6.a(2).
- (3) To qualify for all four (4) of the development incentives listed in Subsection III.H.6.b, above, the Mobility Hub shall include at least six (6) of the Transit Features listed in Subsection III.H.6.a(1) and three (3) of the Amenity Features listed in Subsection III.H.6.a.(2).
- (4) Additional or alternative elements not included in Subsection III.I.7.a may be considered and approved by the DTM Director.
- d. Siting, design and features of a Mobility Hub must be coordinated and approved by DTM.

I. Landscaping

- 1. All landscaping shall consist of 100 percent desert-adapted plant species.
- 2. Except as required by Subsection III.F, Development Transition Standards, a complete or partial exception to Section 7.6 of the UDC, Landscaping and Screening Standards, may be granted in order to encourage infill and redevelopment on constrained sites. If shade is provided for pedestrians and customers, such as along sidewalks, pedestrian circulation paths and outdoor patios (in accordance with Subsection III.J.1), and there are no adverse impacts on adjoining properties, an exception may be granted by the PDSD Director from the landscaping and screening requirements.

- 3. Hardscape areas must include variation in materials and design treatment.
- 4. Seating and other site furnishings shall be located along pedestrian circulation, near building entries and in plazas so as to not interfere with safe pedestrian passage.
- 5. Water features are only permitted in connection with active water harvesting or using a reclaimed water source.

J. Open Space

- 1. Projects shall provide Open Space, such as public plazas or courtyards and enhanced pedestrian passthroughs. Open Spaces are areas designed to accommodate formal or informal public gatherings, and they are one of the ways that spaces, uses and neighborhoods can be linked together.
- 2. See Open Space design criteria included in the Subdistrict diagrams (Section IV) for total required Open Space and amount of required public Open Space.
- 3. Public Open Space plazas shall incorporate at least three (3) of the following features to activate the area:
 - a. Seating that is a minimum sixteen (16) inches in height and thirty (30) inches wide. Ledge benches shall be a minimum thirty (30) inches deep.
 - b. Mixture of areas that provide shade.
 - c. Shade trees.
 - d. Water features or public art.
 - e. Outdoor eating areas or food vendors.
- 4. The Open Space requirement may be waived or reduced by the PDSD Director upon a written finding during the review process that the Project enhances the pedestrian environment even with a smaller percent or elimination of the requirement.
- 5. Open Spaces do not need to be limited to the ground level or outdoors. They may be incorporated into public or semi-private spaces that are open to the public but accessible only to patrons (e.g., patio seating at a restaurant).
- 6. Open Space may be located in different areas of a Project, as long as each area is a minimum 300 square feet, with a minimum dimension of fifteen (15) feet if open on one side only or ten (10) feet if open on two or more sides.
- 7. Parking areas may not be counted as Open Space.

8. Portions of ground-level outdoor Open Space that are not landscaped should be surfaced in textured concrete, pavers, or other similar small-scaled materials with permeable characteristics.

K Historic Preservation

1. General Standards

- a. It is the responsibility of each applicant for the SMD Zoning Option to verify the current Contributing or eligibility status of the property in question with the CHPO.
 The CHPO will review any structure meeting the 50-year age threshold to determine its status as an eligible, individually listed or Contributing Property.
- b. Additions to or alterations of an eligible, individually listed or Contributing Property must meet the U.S. Secretary of the Interior's Standards.

2. Relocation

Relocation of eligible, individually listed or Contributing Property is preferred over demolition.

- a. Relocation proposals shall be considered through the following process:
 - (1) The PRS reviews all Applications for the relocation of eligible, individually listed or Contributing Properties within the SMD. The CHPO will review Relocation Applications within five (5) business days of receipt of a complete Application. A copy of the accepted Application with the CHPO's recommendation shall be transmitted to PRS for review and recommendation. PRS shall forward a recommendation to the PDSD Director within 30 days after acceptance of the application by the CHPO.
 - (2) The recommendations of the PRS and PDSD Director shall be forwarded to the Mayor and Council for consideration.
 - (3) Mayor and Council Review
 - (a) The Mayor and Council will consider the application for relocation in a public hearing. Public notice shall be provided pursuant to UDC Section 3.2.4., Public Notice. Notice shall be mailed to property owners within 400 feet of the existing location of the Property, neighborhood associations within one mile of the existing location of the Property and the TPCHC.

(b) The Applicant must prove that reasonable economic use of the property cannot be made in order for the Mayor and Council to approve the application for relocation. The Applicant is required to attach by affidavit all information required by UDC Section 5.8.10.E.2 (a) and (b).

b. All relocated structures

- (1) Should be relocated within the existing district. If that is not possible, the building should be relocated to a similar area (e.g. commercial to commercial).
- (2) Shall be reconnected to utilities (i.e. water, sewer, electricity).
- (3) Must be able to obtain a C of O.

3. Demolition

Demolition of a historic structure should be an action of last resort.

- a. The SMD Zoning Option may not be used for a Project that proposes demolition of a structure that is any one or combination of the following:
 - (1) A property listed or eligible to be listed in the National or Arizona Register of Historic Places, individually or as a Contributing Property.
 - (2) A property designated as a City Historic Landmark.
- b. For any Project where a demolition of a historic structure occurred on the property after XXX (date of ordinance adoption), the SMD cannot be used.

c. Exceptions

- (1) Partial demolition of a historic structure is allowed if the CHPO determines that the demolition will not cause the structure to be de-listed or to become ineligible for listing in the future.
- (2) If relocation of an eligible, individually listed or Contributing Property proves to be physically or economically infeasible, demolition may be allowed after preparation of a Historic American Buildings Survey ("HABS") Level III report (to be reviewed and approved by the CHPO) and pursuant to UDC Section 5.8.10.E., Demolition Review for Historic Contributing Properties and Historic Landmarks.
- 4. Modifications to Eligible, Individually Listed or Contributing Properties
 - a. New additions should be designed in such a manner that they maintain the character of the primary structure but are clearly identifiable as new. Eligibility and

- use of Federal Historic Tax Credits may require stricter standards. Applicants should contact the State Historic Preservation Office for details and requirements.
- b. The incorporation of an existing historic structure into a larger Project can involve adding or modifying the structure consistent with the U.S. Secretary of the Interior's Standards. These alterations should occur in a manner that will not diminish the historic integrity of the property. Modifications that may be considered appropriate include, but are not limited to, the following:
 - (1) New construction attached or built Adjacent to the historic structure, cantilevering over the structure in a context appropriate with the historic architectural features or added above the existing structure with appropriate stepbacks and viewsheds.
 - (2) A change of use to the historic structure.
 - (3) Modifications to the interior of the structure.
 - (4) The addition of covered or uncovered outdoor patio areas, including but not limited to, seating and service, landscaping, shade elements, artwork, bike parking.
 - (5) Openings added on the sides or at the rear of the building.
 - (6) Reconfiguration of parking areas, including but not limited to, open space, landscaping and outdoor patio area.
- c. All modifications and alterations to Contributing Properties must follow the U.S. Secretary of the Interior's Standards.
- d. Not all standards and guidelines included in Subsections III and IV are appropriate for application to Contributing Properties within the SMD. All Project proposals that include eligible, individually listed or Contributing resources shall be reviewed pursuant to Subsection II.D.4.

L. Signage

The requirements of UDC Article 7A (Sign Standards) shall apply to Projects within the SMD except as provided within this Section.

- 1. In order to utilize this SMD, any existing billboards shall be removed.
- 2. Pursuant to section 7A.10.2.B, signs greater than 50 square feet shall be reviewed by the Design Professional for conformance with these criteria and consistency with the approved Project design. If, in the opinion of the Design Professional, additional review by the SMD DRB is warranted, the Design Professional shall provide such recommendation to the PDSD Director.
- 3. Any Project within the SMD may utilize the Master Sign Programs and Singular Sign Design Option, per UDC Section 7A.7. SMD DRB review is not required unless recommended by the Design Professional/PDSD Director.
- 4. All Projects utilizing the SMD Zoning Option are considered within the General Business Category for the purposes of determining allowable signage.
- 5. For businesses with vehicular and/or pedestrian alleyway access, the alley-facing side of the building is considered a street frontage.
- 6. On eligible, individually listed and Contributing Properties, original signage design should be emulated whenever possible, including but not limited to, total sign area, exposed neon and above-parapet design. Signage shall be reviewed as an architectural feature of the facade by the PRS.
- 7. Existing historic signs from the Sunshine Mile period of significance (pre-1980) that are neither designated Historic Landmark Signs nor otherwise compliant with the current City Sign Standards shall be permitted. Restoration and/or Adaptive Reuse (change of copy) to the historic signs is permitted subject to design review by the SMD DRB.
- 8. Designated Historic Landmark Signs may be relocated into the SMD facing Broadway, away from Affected Residential Properties.
- 9. Projecting signs, including blade signs that are mounted on a building façade or attached to a surface perpendicular to the sign's surface and the normal flow of traffic, are permitted within the SMD.
- 10. Painted wall signs or murals are permitted within the SMD, subject to review by the SMD DRB. Proposed murals on eligible, individually listed or Contributing Properties are subject to historic review per Subsection II.D.4.

- 11. Signs with pan channel lettering and exposed neon are permitted as long as they are facing away from Affected Residential Properties and in conformance with the City-County Outdoor Lighting Code.
- 12. Oversized "script signs" that are architecturally appropriate features of a building facade facing Broadway may be considered through the design review process.
- 13. Interior signs, which are signs that are interior to a Project and not visible from the Adjacent Right-of-Way, such as within a plaza area, are not subject to regulation by the City Sign Code, although electrical permits may be required for certain sign types.
- 14. Street banner signs, which are usually constructed of fabric, canvas, or similar material that is attached to a pole or building, are permitted as part of an overall SMD theme or wayfinding program, or they may be used to promote events within the SMD, subject to compliance with City sight visibility requirements.

M. Environmentally Conscious Design Practices

Each Project shall include seven (7) or more of the following practices.

- 1. Reclaimed water from municipal source or harvested from mechanical systems and treated for landscaping (may count as two (2) of the seven (7) required).
- 2. Adaptive Reuse of an existing structure (may count as three (3) of the seven (7) required).
- 3. Shade for at least seventy (70) percent of parking areas.
- 4. Shade for at least seventy (70) percent of pedestrian areas.
- 5. Cool pavements, or other pervious materials as part of a passive landscape water harvesting system, covering at least twenty-five (25) percent of the total exterior site hardscape.
- 6. Access to transit stop within 650 feet.
- 7. LED outdoor lighting of less than or equal to 3600 kelvin.
- 8. Shade for Short Term Bicycle Parking Facilities.
- 9. Solar panels on roof or on shade structures able to generate equal to or greater than twenty (20) percent of average demand.
- 10. Cool Roof technology meeting current ENERGY STAR specifications.
- 11. Energy-efficient glass better than the minimum requirement per the International Energy Conservation Code for all windows.

- 12. On-site Bicycle Sharing or repair services.
- 13. On-site Car Sharing Services.
- 14. Ten (10) percent of vehicular parking spaces provided also serve as Electric Vehicle ("EV") charging spaces (minimum of 2 spaces).
- 15. Innovative design practice, such as alternative methods of energy savings or production, reduction in water use, or recycled content site paving materials, as demonstrated through professional literature and approved by the PDSD Director.

IV. SMD Subdistricts

A. Euclid/Park Subdistrict

1. Composition

The Euclid/Park Subdistrict anchors the west end of the Sunshine Mile and serves as a transition area into Downtown Tucson. Generally, the Euclid/Park Subdistrict includes the area along Broadway Boulevard between Euclid Avenue and Mountain Avenue and the commercial/industrial properties both north and south of Broadway Boulevard on Park Avenue. (Detailed boundaries are indicated on Figure IV.A.1: Euclid/Park Subdistrict Map.)

2. Character Description

The Euclid/Park Subdistrict, with its proximity to Downtown, will be characterized by high-intensity, Mixed-Use Development and urban densities and may even be viewed as an extension of Downtown.

This Subdistrict also features two Subareas, each with distinct characteristics: one on the north side of Broadway Boulevard and the other to the south:

a. Park Subarea

The Park Subarea, identified on the *Euclid/Park Subdistrict Map*, extends both north and south of Broadway Boulevard, primarily along Park Avenue, to 8th Street. The Park Subarea includes a number of properties with higher-intensity underlying zoning (i.e. R-3, C-1 and C-2), and it also encompasses the "TUSD Block", which is located between Park Avenue, 9th Street, Fremont Avenue and Hughes Street. The Park Subarea is intended to be a transition between the neighborhood and the Euclid Subdistrict and includes the Lost Barrio.

The Iron Horse, Pie Allen and Rincon Heights Neighborhoods all overlay portions of Park, which is primarily envisioned to be a residential area where higher-density housing options are encouraged to support retail and services along the Sunshine Mile, as well as the University of Arizona.

b Fuclid Subarea

Portions of the Euclid Subarea are located within the Barrio San Antonio and Miles neighborhoods south of Broadway Boulevard. Generally, Euclid extends

from Aviation Parkway on the west to 15th Street on the south and taking in the properties Adjacent to Park Avenue. (See Euclid/Park Subdistrict Map.)

The properties in Euclid Subarea are predominantly industrial-zoned, which currently limits their development potential. Euclid Subarea provides opportunities for Mixed-Use Development featuring light industrial and/or commercial spaces with residential components that are not currently permitted within the underlying industrial zoning. Light industrial uses, especially in the form of artisan, craftwork and "makerspaces", are encouraged. High-density residential uses are also appropriate and will provide the population necessary to support commercial development along the Sunshine Mile and Park Avenue.

3. Development Standards

a. Park Subarea Standards

(1) Density

The maximum residential density permitted within the Park Subarea is 64 RAC.

(2) Dimensional Standards

The dimensional standards illustrated in Figures IV.A.4.a(2)(a)-(d) shall apply to all Projects within the Park Subarea.

(3) Arroyo Chico Greenway

The planned Arroyo Chico Greenway traverses a portion of the Park Subarea. Applicant shall work with the City Parks & Recreation Department to determine if improvements related to the Arroyo Chico Greenway are required as part of a Project.

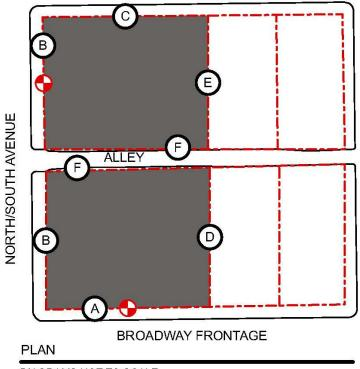
KEY SUNSHINE MILE DISTRICT OVERLAY BOUNDARY SUBAREA BOUNDARY EUCLID/PARK PARK SUBAREA **SUBDISTRICT**

Figure IV.A.1: Euclid/Park Subdistrict Map

EUCLID SUBAREA

Figure IV.A.4.a(2)(a): Park Subarea – Building Placement

EAST/WEST STREET



BUILDABLE AREA

CURB LINE
PROPERTY LINE
PRIMARY FACADE

REQUIRED SETBACK
PER PLAN DIAGRAM
AND TABLE BELOW

DIAGRAMS NOT TO SCALE

EUCLID-PARK SUBDISTRICT				
PARK SUBAREA STANDARDS				
BUILDING PLACEMENT STANDARDS		SPECIFIC REQUIRMENTS		
Street Setback (Distance from Property Line) (1)		Street Setback is defined as the line at which construction of a		
Broadway Frontage	0 Ft. A	building facade is to occur on a lot.		
N/S Avenue	0 Ft. B	A Street Setback runs parallel to, and is measured from, street front		
E/W Street (2)	0 Ft. C	property lines and is established to		
Yard/Alley Setback (Distance from Property Line)		create an even building facade line on a street. Street Setback applies		
Side Yard (3)	0 Ft. D	to street frontage only (both		
Rear Yard	0 Ft. E	primary and secondary streets at corner lots) and only applies when		
Alley	0 Ft. F	new building footprint exceeds		
		25% of the site area. Where applicable, 75% of new building		
		frontage must be located at or near the Street Setback. 2 - Adjacent to Affected Residential Property, comply with prevailing setback. 3 - 20' When Adjacent to an Affected Residential Property.		

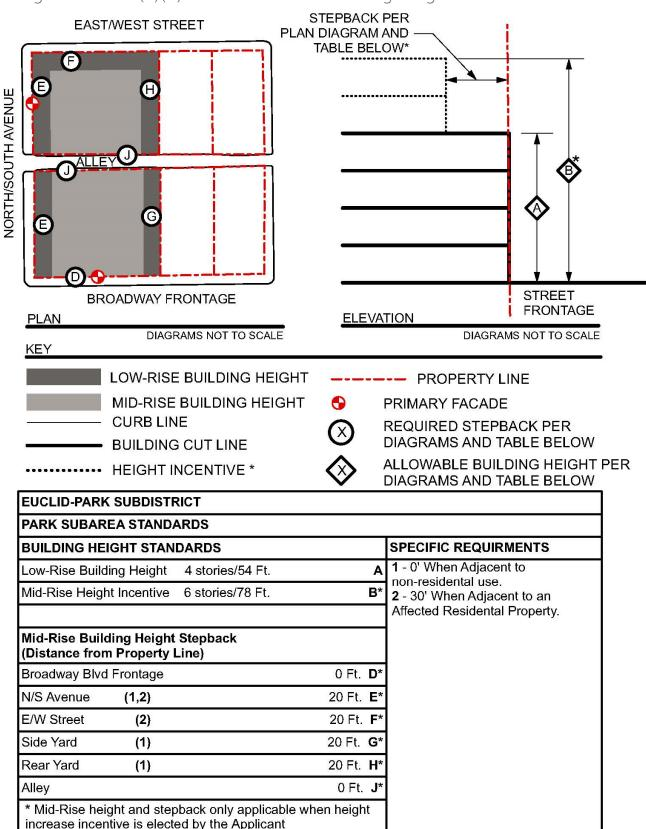


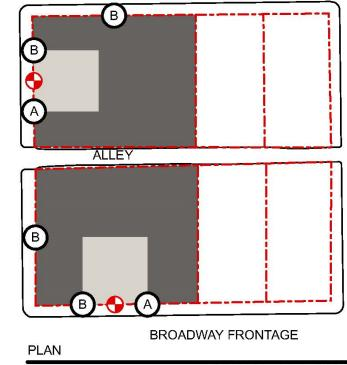
Figure IV.A.4.a(2)(b): Park Subarea – Building Height

Note: Low-Rise Setbacks are defined in the Building

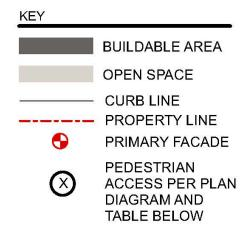
Placement Standards

Figure IV.A.4.a(2)(c): Park Subarea – Open Space

EAST/WEST STREET



NORTH/SOUTH AVENUE



DIAGRAMS NOT TO SCALE

EUCLID-PARK SUBDISTRICT				
PARK SUBAREA STANDARDS				
OPEN SPACE STANDARDS		SPECIFIC REQUIRMENTS		
Lot Coverage		1 - Covered by impervious surfaces such as, but not limited to, buildings		
Maximum Lot Coverage (1)	85%	drives, or parking. **		
Open Space (8)		2 - Usable Open Space does not need to be located on the ground -		
Open Space at Multi-Unit Dwelling	g (2,3,4) 30 sqft/DU (5)	green roof or terrace is acceptable.		
Open Space at Non-Residential	Min. 10% Lot area	3 - Usable Open Space may be a combination of private and Public		
Min. Landscaped Area	30% of Open Space (7)	Open Space.*		
Pedestrian Access				
Pedestrian Access to Open Space Required A				
Main Entrance Location (6)	Primary or Secondary St. B	30 sq. ft. per dwelling unit or 30% of lot area, whichever is greater.		
* New developments sites that exceed 1/4 Acre are required to provide 30% of the Open Space required as Public Open Space. ** Covered, shaded Open Space (arcades, pergolas, etc.) can count toward the Open Space requirements		 of lot area, whichever is greater. 6 - Main entrance location shall be directly accessed from a sidewalk along a street rather than from a parking lot. 7 - Minimum landscape requirement applies only to Public Open Space. 8 - Adaptive Reuse projects on sites under 1/2 Acre are exempt from the Open Space requirements 		

Figure IV.A.4.a(2)(d): Park Subarea – Building Massing

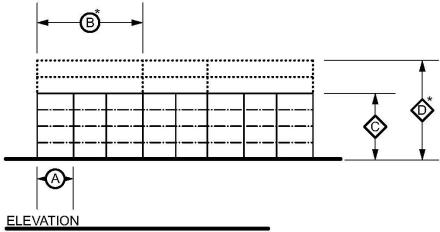


DIAGRAM NOT TO SCALE

EUCLID-PARK SUBDISTRICT					
PARK SUBAREA STANDAR	PARK SUBAREA STANDARDS				
BUILDING MASSING STAN	DARDS	SPECIFIC REQUIRMENTS			
Articulation		1 - Any building over 50 ft. wide			
Minimum unbroken buildin	g mass	must be broken down to read as a series of buildings no wider than			
Low-Rise Minimum (1)	50 Ft. Max A	50 ft. and should include a variety of facades.			
Mid-Rise Minimum (2)	150 Linear Ft. Max B *				
	150 contin				
Building Height		broken by a low-rise facade not to exceed 4 stories or 54 ft. in height,			
Low-Rise Height	54 Ft. Max or 4 stories C	as shown in the Figure above.			
Mid-Rise Height	78 Ft. Max or 6 stories D*				
		1			
* Mid-Rise Height Incentive					
increase incentive is elected	by the Applicant				

b. Euclid Subarea Standards

(1) Density

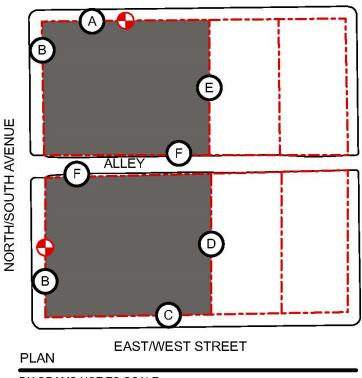
The maximum residential density permitted within the Euclid Subarea is 90 RAC.

(2) Dimensional Standards

The dimensional standards illustrated in Figures IV.A.4.b(2)(a)-(d) shall apply to all Projects within the Euclid Subarea.

Figure IV.A.4.b(2)(a): Euclid Subarea – Building Placement

BROADWAY FRONTAGE



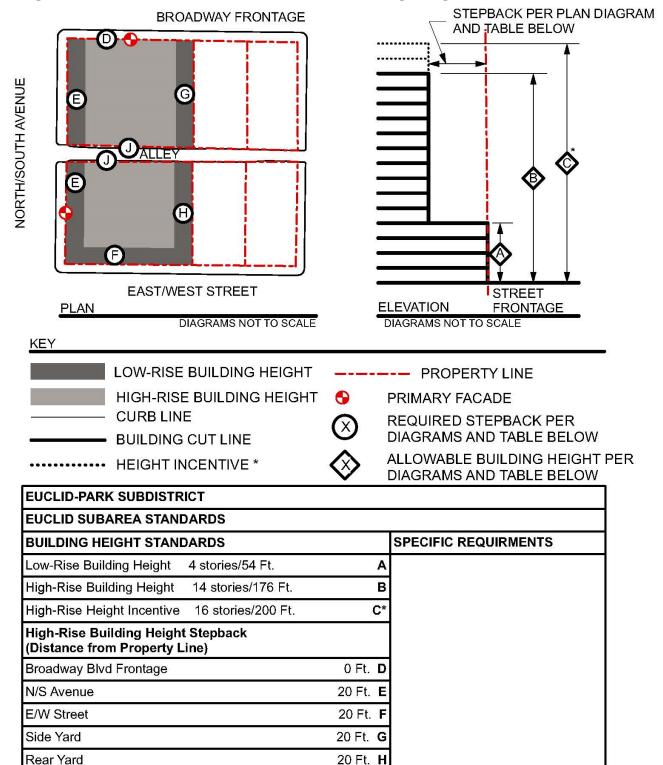
BUILDABLE AREA

CURB LINE
PROPERTY LINE
PRIMARY FACADE

REQUIRED SETBACK
PER PLAN DIAGRAM
AND TABLE BELOW

DIAGRAMS NOT TO SCALE

EUCLID-PARK SUBDISTRICT			
EUCLID SUBAREA STANDARDS			
BUILDING PLACEMENT STANDARDS			SPECIFIC REQUIRMENTS
Street Setback (Distance from Property Line) (1)			Street Setback is defined as the line at which construction of a
Broadway Frontage	0 Ft.	Α	building facade is to occur on a lot.
N/S Avenue	0 Ft.	В	A Street Setback runs parallel to, and is measured from, street front
E/W Street	0 Ft.	С	property lines and is established to
Yard/Alley Setback (Distance from Property Line)			create an even building facade line on a street. Street Setback applies
Side Yard	0 Ft.	D	to street frontage only (both
Rear Yard	0 Ft.	Е	primary and secondary streets at corner lots) and only applies when
Alley	0 Ft.	F	new building footprint exceeds
			25% of the site area. Where applicable, 75% of new building
			frontage must be located at or near
			the Street Setback.



0 Ft. J

* Only applicable when height increase incentive is elected by

Note: Low-Rise Setbacks are defined in the Building

Alley

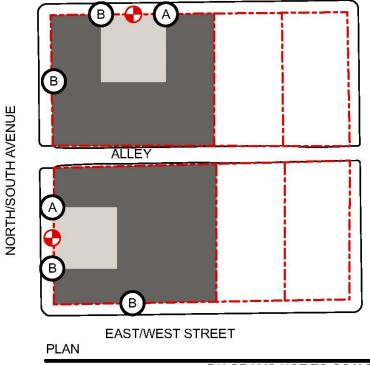
the Applicant

Placement Standards

Figure IV.A.4.b(2)(b): Euclid Subarea – Building Height

Figure IV.A.4.b(2)(c): Euclid Subarea – Open Space

BROADWAY FRONTAGE



BUILDABLE AREA

OPEN SPACE

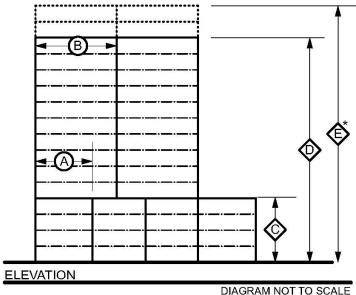
CURB LINE
PROPERTY LINE
PRIMARY FACADE

PEDESTRIAN
ACCESS PER PLAN
DIAGRAM AND
TABLE BELOW

DIAGRAMS NOT TO SCALE

EUCLID-PARK SUBDISTRICT			
EUCLID SUBAREA STANDARDS			
OPEN SPACE STANDARDS		SPECIFIC REQUIRMENTS	
Lot Coverage		 1 - Covered by impervious surfaces such as but not limited to buildings, 	
Maximum Lot Coverage (1)	100%	drives, or parking. **	
Open Space		2 - Usable Open Space does not need to be located on the ground -	
Open Space at Multi-Unit Dwelling (2,3,4)	green roof or terrace is acceptable.		
Open Space at Non-Residential	Min. 10% Lot area	3 - Usable Open Space may be a combination of private and Public	
Min. Landscaped Area 30% Open Space (7)		Open Space.* 4 - Parking may not be counted as Open Space. 5 - Open space at multi-dwelling is 20 sq. ft. per dwelling unit or 25% of lot area, whichever is greater. 6 - Main entrance location shall be directly accessed from a sidewalk along a street rather than from a parking lot. 7 - Minimum landscape requirement applies only to Public Open Space. 8 - Adaptive Reuse projects on sites under 1/2 Acre are exempt from the Open Space requirements	
Pedestrian Access			
Pedestrian Access to Open Space Required A			
Main Entrance Location (6) Primary or Secondary St. B			
* New developments sites that exceed 1/4 Acre are required to provide 30% of the Open Space required as Public Open Space. ** Covered, shaded Open Space (arcades, pergolas, etc.) can count toward the Open Space requirements			

Figure IV.A.4.b(2)(d): Euclid Subarea – Building Massing



KEY		DIAGRAM NOT TO SCALE
BUILDING ELEVATION FLOOR LINE GROUND PLANE	⊗ ⊗	REQUIRED ARTICULATION PER DIAGRAMS AND TABLE BELOW ALLOWABLE BUILDING HEIGHT PER DIAGRAMS AND TABLE BELOW
******* HEIGHT INCENTIVE *		

EUCLID-PARK SUBDISTRICT			
EUCLID SUBAREA STANDAI	RDS		
BUILDING MASSING STAND	ARDS	SPECIFIC REQUIRMENTS	
Articulation		1 - Any building over 50 ft. wide	
Minimum unbroken building	mass	must be broken down to read as a series of buildings no wider than	
Low-Rise Minimum (1)	50 Ft. Max A	50 ft. and should include a variety of facades.	
High-Rise Minimum (2)	100 Linear Ft. Max B *	2- High-rise facades of more than	
		100 continuous linear feet must be broken by a low-rise facade not to	
Building Height		exceed 4 stories or 54 ft. in height,	
Low-Rise Height	54 Ft. Max or 4 stories C	as shown in the Figure above.	
High-Rise Height	176 Ft. Max or 14 stories D		
High-Rise Height Incentive	200 Ft. Max or 16 stories E*		
* High-Rise Height Incentive of			
increase incentive is elected b	y the Applicant		

c. Additional Development Standards within the Euclid/Park Subdistrict

(1) Transitions

The following standards are established to enhance and protect the existing neighborhood, as well as mitigate potential negative impacts on existing single-family residential uses Adjacent to the Euclid/Park Subdistrict.

- (a) Buffers and/or screening shall be provided between the Project and an Affected Residential Property and may include features such as landscaping, walls, architectural features, artwork or other enhancements (or combination of enhancements).
- (b) All loading and unloading areas, docks and platforms in connection with, and accessory to, an industrial use shall be entirely enclosed on all sides by a building or solid wall six feet in height. Such loading and unloading areas, docks and platforms shall be located as far from an Affected Residential Property as is reasonably possible.

(2) Architecture

Newly constructed buildings shall provide windows, window displays, or visible activity on the ground floor for at least fifty (50) percent of frontage.

(3) Streets

Incorporate "Complete Streets" designs on Adjacent collectors and local streets, where appropriate, to improve access for all roadway users, including bicyclists and pedestrians.

B. Bungalow Subdistrict

1. Composition

The Bungalow Subdistrict includes the stretch of the Sunshine Mile roughly between Santa Rita and Martin Avenues. Although the boundaries of this Subdistrict are largely confined to properties with frontage on Broadway Boulevard, and thereby avoiding Adjacent single-family properties, there are a few opportunities for development of larger blocks that have higher-intensity underlying zoning (i.e. R-2, R-3, C-1 and C-2). The boundaries are illustrated on *Figure IV.B.1: Bungalow Subdistrict Map*.

2. Character Description

The Bungalow Subdistrict is characterized by its small, historic buildings that should be celebrated through their preservation and Adaptive Reuse into local businesses and neighborhood uses.

Figure IV.B.1: Bungalow Subdistrict Map



SUNSHINE MILE DISTRICT BUNGALOW SUBDISTRICT



3. Development Standards

a. Density

The maximum residential density permitted within the Bungalow Subdistrict is 40 RAC.

b. Dimensional Standards

The dimensional standards illustrated in Figures IV.B.4.b(1)-(4) shall apply to all Projects within the Bungalow Subdistrict.

c. Additional Development Standards within Bungalow Subdistrict

(1) Streets as Public Spaces

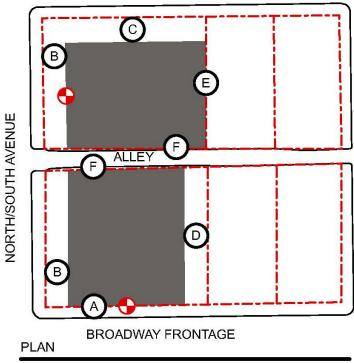
Certain streets within the Bungalow Subdistrict, such as Cherry Avenue, are encouraged to be incorporated into the Project(s) to serve as Shared Parking opportunities, Open Space and transition areas.

(2) Architecture

Newly constructed buildings shall provide windows, window displays, or visible activity on the ground floor for at least seventy-five (7550) percent of frontage on Broadway Boulevard.

Figure IV.B.4.b(1): Bungalow Subdistrict – Building Placement

EAST/WEST STREET



BUILDABLE AREA

CURB LINE
PROPERTY LINE
PRIMARY FACADE

REQUIRED SETBACK
PER PLAN DIAGRAM
AND TABLE BELOW

DIAGRAMS NOT TO SCALE

BUNGALOW S	UBDISTRICT				
BUNGALOW S	UBDISTRICT STANDARDS				
BUILDING PLACEMENT STANDARDS SPECIFIC REQUIRMENTS					
Street Setback	(distance from Property Line) (1)		1 - Street Setback is defined as the	
Broadway Front	age	0 Ft		ine at which construction of a pullding facade is to occur on a lot.	
N/S Avenue		20 Ft.	в	A Street Setback runs parallel to, and is measured from, street front	
E/W Street	(2)	20 Ft.		property lines and is established to	
Yard/Alley Setback (Distance from Property Line)			create an even building facade line		
Side Yard		15 Ft.	D t	on a street. Street Setback applies to street frontage only (both	
Rear Yard	(3)	0 Ft.		orimary and secondary streets at corner lots) and only applies when	
Alley		0 Ft.	F r	new building footprint exceeds	
			10.00	25% of the site area. Where	
			f t f s	 applicable 75% of new building frontage must be located at or net the Street Setback. 2 - Adjacent to Affected Resident Property, comply with prevailing setback. 3 - 30' When Adjacent to an Affected Residential Property. 	

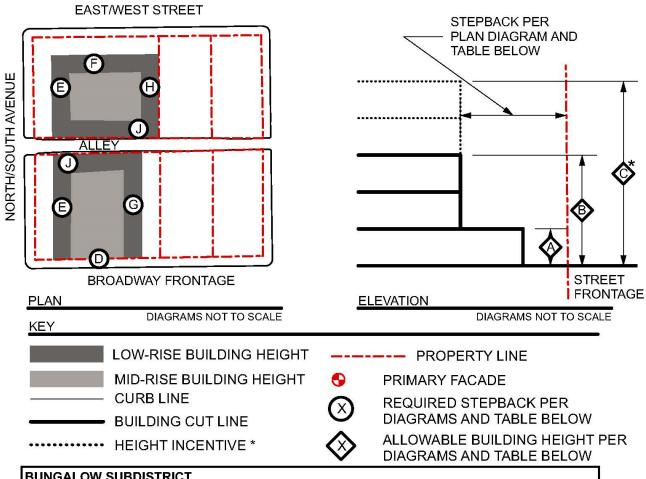
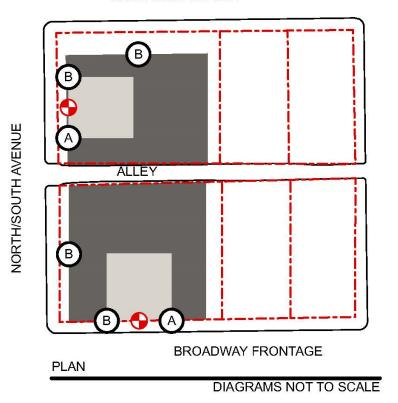


Figure IV.B.4.b(2): Bungalow Subdistrict – Building Height

	•	DIAGRAMS AND TABLE BELOW
BUNGALOW SUBDISTRICT		
BUNGALOW SUBDISTRICT STANDARDS		
BUILDING HEIGHT STANDARDS		SPECIFIC REQUIRMENTS
Low-Rise Building Height 1 story/18 Ft.	Α	1 - 0' When Adjacent to
Mid-Rise Building Height 3 stories/42 Ft.	В	non-residental use. 2 - 30' When Adjacent to an
Mid-Rise Height Incentive 5 stories/ 66 Ft.	C*	Affected Residental Property.
Mid-Rise Building Height Stepback (Distance from Property Line)		
Broadway Frontage	0 Ft. D	
N/S Avenue	30 Ft. E	
E/W Street	35 Ft. F	
Side Yard (1) (2)	20 Ft. G	
Rear Yard (1)	60 Ft. H	
Alley (1)	10 Ft. J	
* Only applicable when height increase incentive the applicant Note: Low-Rise Setbacks are defined in the Buil Placement Standards		

Figure IV.B.4.b(3): Bungalow Subdistrict – Open Space

EAST/WEST STREET



BUNGALOW SUBDISTRICT

BUILDABLE AREA

OPEN SPACE

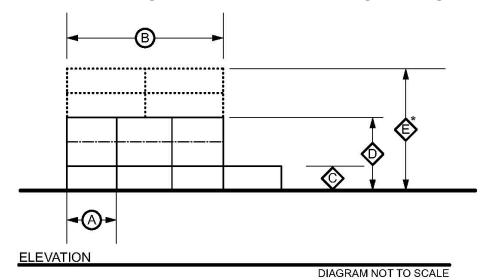
CURB LINE
PROPERTY LINE
PRIMARY FACADE

PEDESTRIAN
ACCESS PER PLAN
DIAGRAM AND
TABLE BELOW

BUNGALOW SUBDISTRICT STANDARDS OPEN SPACE STANDARDS Lot Coverage Maximum Lot Coverage (1) 50% Open Space Open Space at Multi-Unit Dwelling (2,3,4) 30 sqft/DU (5) Open Space at Non-Residential Min. 10% Lot area Min. Landscaped Area 60% Open Space (7) **Pedestrian Access** Pedestrian Access to Open Space Required A Main Entrance Location (6) Primary or Secondary St. B * New developments sites that exceed 1/4 Acre are required to provide 30% of the Open Space required as Public Open Space. parking lot. ** Covered, shaded Open Space (arcades, pergolas, etc.) can count toward the Open Space requirements

SPECIFIC REQUIRMENTS 1 - Covered by impervious surfaces such as but not limited to buildings, drives, or parking. ** 2 - Usable Open Space does not need to be located on the ground green roof or terrace is acceptable. 3 - Usable Open Space may be a combination of private and Public Open Space.* 4 - Parking may not be counted as Open Space. 5 - Open space at multi-dwelling is 30 sq. ft. per dwelling unit or 30% of lot area, whichever is greater. 6 - Main entrance location shall be directly accessed from a sidewalk along a street rather than from a 7 - Minimum landscape requirement applies only to Public Open Space. 8 - Adaptive Reuse projects on sites under 1/2 Acre are exempt from the Open Space requirements

Figure IV.B.4.b(4): Bungalow Subdistrict – Building Massing



BUILDING ELEVATION

REQUIRED ARTICULATION PER DIAGRAMS AND TABLE BELOW

ALLOWABLE BUILDING HEIGHT PER DIAGRAMS AND TABLE BELOW

******* HEIGHT INCENTIVE *

BUNGALOW SUBDISTRICT		
BUNGALOW SUBAREA STAN	DARDS	
BUILDING MASSING STANDA	RDS	SPECIFIC REQUIRMENTS
Articulation		1 - Any building over 35 ft. wide must be broken down to read as a
Minimum unbroken building n	nass	series of buildings no wider than
Low-Rise Minimum (1)	50 Ft. Max A	35 ft. and should include a variety of facades.
Mid-Rise Minimum (1)	50Ft. Max A	2*- Mid-rise facades of more than
Mid-Rise Minimum (2) 75 Linear Ft. Max B*		75 continuous linear feet must be broken by a low-rise facade not to
Building Height		exceed 1 stories or 18 ft. in height,
Low-Rise Height	18 Ft. Max or 1 stories C	as shown in the Figure above.
Mid-Rise Height	38 Ft. Max or 3 stories D	
Mid-Rise Height Incentive	66 Ft. Max or 5 stories E*	
* Mid-Rise Height Incentive only increase incentive is elected by		

C. Kino Subdistrict

1. Composition

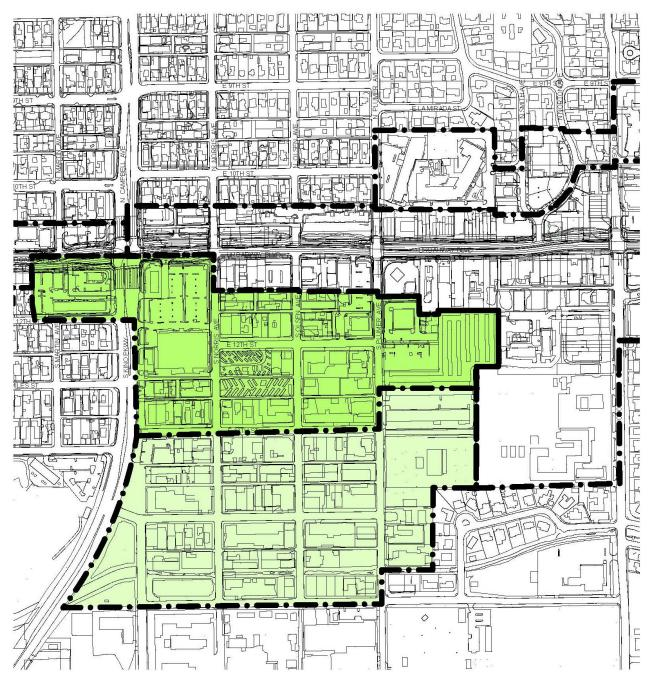
The Kino Subdistrict includes the Broadway Boulevard frontage between Martin and Norris Avenues (the Kino North Subarea). It also encompasses the industrial-zoned properties south of Broadway Boulevard, generally from 13th Street to 15th Street, between Kino Parkway and Tucson Boulevard, referred to as the Kino South Subarea. The boundaries are shown on *Figure IV.C.1: Kino Subdistrict Map*.

2. Character Description

The Kino North Subarea presents an opportunity to infill many vacant lots and adapt many of its buildings to new uses. Located at the center of the SMD, the Kino North Subarea is a prime location for Transit-Oriented Development, including mobility hubs and high-density residential and commercial development. Like the Euclid Subarea, the Kino North Subarea provides opportunities for Mixed-Use Development featuring industrial and/or commercial spaces with residential components not currently permitted utilizing the underlying industrial zoning. Light industrial uses, such as artisan, craftwork and "makerspaces", are encouraged along with high-density residential uses to provide the concentration of people to support the commercial uses along the Sunshine Mile and increased security for the neighborhood with more "eyes on the street" around the clock.

The Kino South Subarea, located in the Arroyo Chico Neighborhood, includes many existing industrial properties that present creative Adaptive Reuse opportunities. While promoting the industrial uses permitted in the underlying zoning, complementary uses, including retail, bars and restaurants, will be allowed to create a more dynamic mix of street-level activity. This mix of uses will also complement the higher residential density in the Kino North Subarea.

Figure IV.C.1: Kino Subdistrict Map



SUNSHINE MILE DISTRICT KINO SUBDISTRICT





3. Development Standards

a. Kino North Subarea Standards

(1) Density

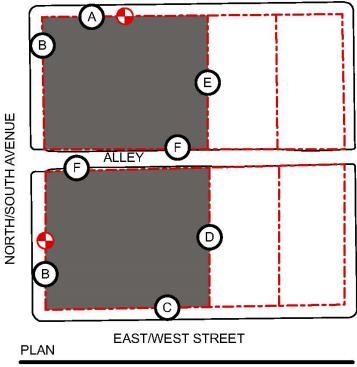
The maximum residential density permitted within the Kino North Subarea is 90 RAC.

(2) Dimensional Standards

The dimensional standards illustrated in Figures IV.C.4.a(2)(a)-(d) shall apply to all Projects within the Kino North Subarea.

Figure IV.C.4.a(2)(a): Kino North Subarea – Building Placement

BROADWAY FRONTAGE



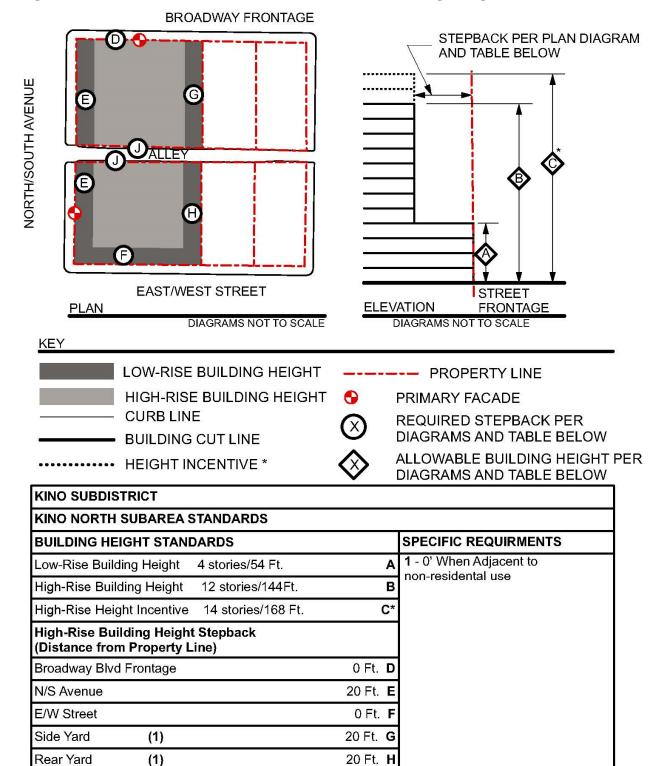
BUILDABLE AREA

CURB LINE
PROPERTY LINE
PRIMARY FACADE

REQUIRED SETBACK
PER PLAN DIAGRAM
AND TABLE BELOW

DIAGRAMS NOT TO SCALE

KINO SUBDISTRICT			
KINO NORTH SUBAREA STANDARDS			
BUILDING PLACEMENT STANDARDS		SPECIFIC REQUIRMENTS	
Street Setback (Distance from Property Line) (1)		1 - Street Setback is defined as the	
Broadway Frontage	0 Ft. A	line at which construction of a building facade is to occur on a lot.	
N/S Avenue	0 Ft. B	A Street Setback runs parallel to, and is measured from, street front	
E/W Street (2)	0 Ft. C	property lines and is established to	
Yard/Alley Setback (Distance from Property Line)		create an even building facade line on a street. Street Setback applies	
Side Yard (3)	0 Ft. D	to street frontage only (both	
Rear Yard	0 Ft. E	primary and secondary streets at corner lots) and only applies when	
Alley	0 Ft. F	new building footprint exceeds	
		25% of the site area. Where	
		 applicable, 75% of new building frontage must be located at or net the Street Setback. 2 - Adjacent to Affected Resident Property, comply with prevailing setback. 3 - 20' When Adjacent to an Affected Residential Property. 	



0 Ft. J

* Only applicable when height increase incentive is elected by

Note: Low-Rise Setbacks are defined in the Building

Alley

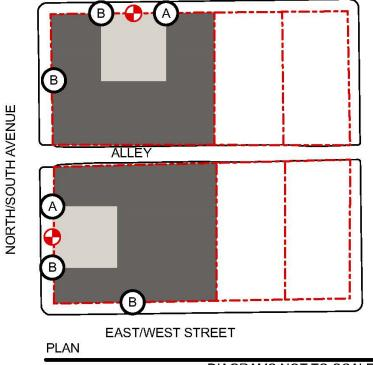
the Applicant

Placement Standards

Figure IV.C.4.a(2)(b): Kino North Subarea – Building Height

Figure IV.C.4.a(2)(c): Kino North Subarea – Open Space

BROADWAY FRONTAGE



BUILDABLE AREA

OPEN SPACE

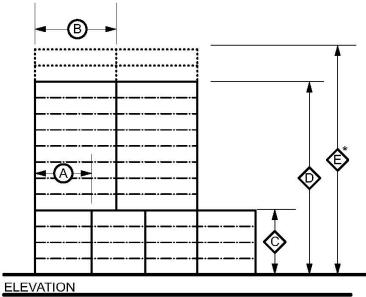
CURB LINE
PROPERTY LINE
PRIMARY FACADE

PEDESTRIAN
ACCESS PER PLAN
DIAGRAM AND
TABLE BELOW

DIAGRAMS NOT TO SCALE

KINO SUBDISTRICT	
KINO NORTH SUBAREA STANDARDS	
OPEN SPACE STANDARDS	SPECIFIC REQUIRMENTS
Lot Coverage	 1 - Covered by impervious surfaces such as but not limited to buildings,
Maximum Lot Coverage (1)	90% drives, or parking. **
Open Space	2 - Usable Open Space does not need to be located on the ground -
Open Space at Multi-Unit Dwelling (2,3,4) 20 sqft/D	U (5) green roof or terrace is acceptable.
Open Space at Non-Residential Min. 10% Lot	area 3 - Usable Open Space may be a combination of private and Public
Min. Landscaped Area 20% Open Space (7	7) Open Space.*
Pedestrian Access	4 - Parking may not be counted as Open Space.
Pedestrian Access to Open Space Require	ed A 5 - Open space at multi-dwelling is
Main Entrance Location (6) Primary or Secondary	St. B 20 sq. ft. per dwelling unit or 25% of lot area, whichever is greater.
* New developments sites that exceed 1/4 Acre are required to provide 30% of the Open Space required as Public Open Space. ** Covered, shaded Open Space (arcades, pergolas, etc.) can count toward the Open Space requirements	 6 - Main entrance location shall be directly accessed from a sidewalk along a street rather than from a parking lot. 7 - Minimum landscape requirement applies only to Public Open Space. 8 - Adaptive Reuse projects on sites under 1/2 Acre are exempt from the Open Space requirements

Figure IV.C.4.a(2)(d): Kino North Subarea – Building Massing



KEY	ELLVATION		DIAGRAM NOT TO SCALE
	BUILDING ELEVATION FLOOR LINE GROUND PLANE HEIGHT INCENTIVE *	⊗ ⊗	REQUIRED ARTICULATION PER DIAGRAMS AND TABLE BELOW ALLOWABLE BUILDING HEIGHT PER DIAGRAMS AND TABLE BELOW

KINO SUBDISTRICT					
KINO NORTH STANDARDS	KINO NORTH STANDARDS				
BUILDING MASSING STANDA	ARDS	SPECIFIC REQUIRMENTS			
Articulation		1 - Any building over 50 ft. wide must be broken down to read as a			
Minimum unbroken building	mass	series of buildings no wider than			
Low-Rise Minimum (1)	50 Ft. Max A	50 ft. and should include a variety of facades.			
High-Rise Minimum (2)	100 Linear Ft. Max B*	2- High-rise facades of more than			
		100 continuous linear feet must be broken by a low-rise facade not to			
Building Height		exceed 4 stories or 54 ft. in height			
Low-Rise Height	54 Ft. Max or 4 stories C	as shown in the Figure above.			
High-Rise Height	144 Ft. Max or 12 stories D				
High-Rise Height Incentive	168 Ft. Max or 14 stories E*				
* High-Rise Height Incentive o increase incentive is elected b					

b. Kino South Subarea Standards

The dimensional standards illustrated in Figures IV.C.4.b(2)(a)-(d) shall apply to all Projects within the Kino South Subarea.

c. Additional Development Standards within the Kino Subdistrict

(1) Transitions

The following standards are established to enhance and protect the existing neighborhood, as well as mitigate potential negative impacts on existing single-family residential uses Adjacent to the Kino Subdistrict.

- (a) Buffers and/or screening shall be provided between the Project and an Affected Residential Property and may include features such as landscaping, walls, architectural features, artwork or other enhancements (or combination of enhancements).
- (b) All loading and unloading areas, docks and platforms in connection with, and accessory to, an industrial use shall be entirely enclosed on all sides by a building or solid wall six (6) feet in height. Such loading and unloading areas, docks and platforms shall be located as far from an Affected Residential Property as is reasonably possible.

(2) Architecture

- (a) Newly constructed buildings shall provide windows, window displays, or visible activity on the ground floor for at least fifty (50) percent of frontage.
- (b) A single plane of façade on a newly constructed building shall be no longer than fifty (50) feet without architectural detail.

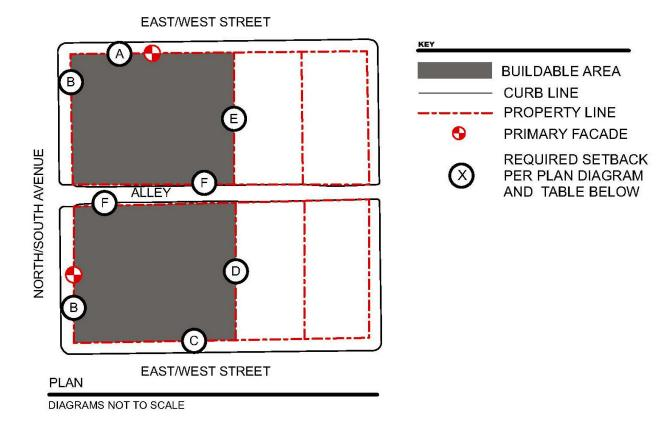
(3) Streets

Incorporate "Complete Streets" designs on Adjacent collectors and local streets, where appropriate, to improve access for all roadway users, including bicyclists and pedestrians.

(4) Arroyo Chico Greenway

The planned Arroyo Chico Greenway traverses a portion of the Kino South Subarea. Applicant shall work with the City Parks & Recreation Department to determine if improvements related to the Arroyo Chico Greenway are required as part of a Project.

Figure IV.C.4.b(2)(a): Kino South Subarea – Building Placement



KINO SUBDISTRICT		
KINO SOUTH SUBAREA STANDARDS		
BUILDING PLACEMENT STANDARDS		SPECIFIC REQUIRMENTS
Street Setback (Distance from Property Line) (1)		1 - Street Setback is defined as the line at which construction of a
Broadway Frontage	N/A A	building facade is to occur on a lot.
N/S Avenue	0 Ft. B	A Street Setback runs parallel to, and is measured from, street front
E/W Street (2)	0 Ft. C	property lines and is established to
Yard/Alley Setback (Distance from Property Line)		create an even building facade line on a street. Street Setback applies
Side Yard (3)	0 Ft. D	to street frontage only (both
Rear Yard	0 Ft. E	primary and secondary streets at corner lots) and only applies when
Alley	0 Ft. F	new building footprint exceeds
		25% of the site area. Where applicable, 75% of new building
		frontage must be located at or near the Street Setback. 2 - Adjacent to Affected Residential Property, comply with prevailing setback.
		3 - 20' When Adjacent to an Affected Residential Property.

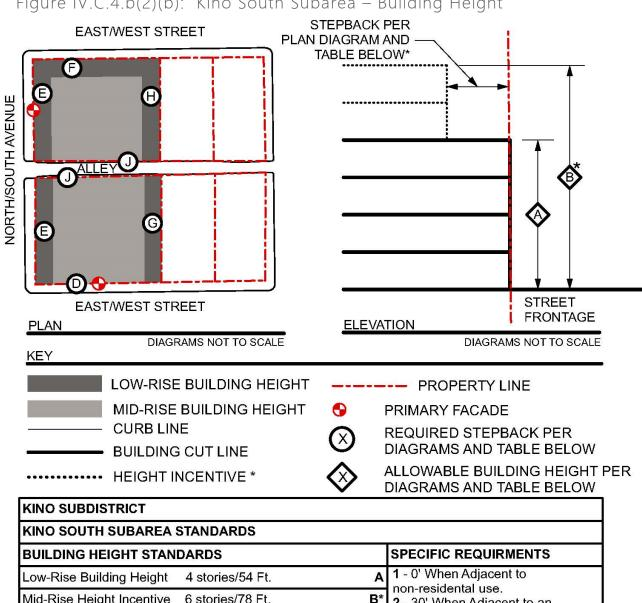
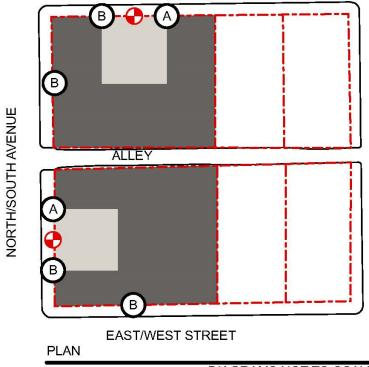


Figure IV.C.4.b(2)(b): Kino South Subarea - Building Height

BUILDING HE	IGHT STAN	IDARDS			SPECIFIC REQUIRMENTS
Low-Rise Build	ing Height	4 stories/54 Ft.		Α	1 - 0' When Adjacent to
Mid-Rise Heigl	nt Incentive	6 stories/78 Ft.		В*	L 00 Whom tajaocht to an
Mid-Rise Build (Distance fror					Affected Residental Property
Broadway Blvo			0 Ft.	D*	1
N/S Avenue	(1,2)		20 Ft.	E*	1
E/W Street	(2)		20 Ft.	F*	1
Side Yard	(1)		20 Ft.	G*	1
Rear Yard	(1)		20 Ft.	Н*	1
Alley			0 Ft.	J*	1
Alley * Mid-Rise hei increase incer	ght and ste tive is elec e Setbacks	pback only applicable wh ted by the Applicant are defined in the Buildir	0 Ft. en heigh	J*	4

Figure IV.C.4.b(2)(c): Kino South Subarea – Open Space

EAST/WEST STREET



BUILDABLE AREA

OPEN SPACE

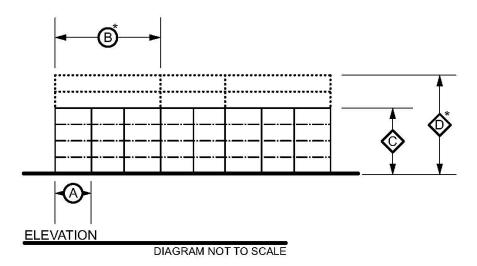
CURB LINE
PROPERTY LINE
PRIMARY FACADE

PEDESTRIAN
ACCESS PER PLAN
DIAGRAM AND
TABLE BELOW

DIAGRAMS NOT TO SCALE

KINO SUBDISTRICT		
KINO SOUTH SUBAREA STANDARDS		
OPEN SPACE STANDARDS	Ş	SPECIFIC REQUIRMENTS
Lot Coverage		1 - Covered by impervious surfaces
Maximum Lot Coverage (1)	90%	such as but not limited to buildings, drives, or parking. **
Open Space		2 - Usable Open Space does not need to be located on the ground -
Open Space at Multi-Unit Dwelling (2,3,4) 20 sqft/D	U (5)	green roof or terrace is acceptable.
Open Space at Non-Residential Min. 10% Lot		3 - Usable Open Space may be a combination of private and Public
Min. Landscaped Area 20% Open Space (7	7) (common space.*
Pedestrian Access		4 - Parking may not be counted as Open Space.
Pedestrian Access to Open Space Require	ed A	5 - Open space at multi-dwelling is
Main Entrance Location (6) Primary or Secondary		20 sq. ft. per dwelling unit or 25% of lot area, whichever is greater.
* New developments sites that exceed 1/4 Acre are required to provide 30% of the Open Space required as Public Open Space. ** Covered, shaded Open Space (arcades, pergolas, etc.) can count toward the Open Space requirements		 6 - Main entrance location shall be directly accessed from a sidewalk along a street rather than from a parking lot. 7 - Minimum landscape requirement applies only to Public Open Space. 8 - Adaptive Reuse projects on sites under 1/2 Acre are exempt from the Open Space requirements

Figure IV.C.4.b(2)(d): Kino South Subarea – Building Massing



KINO SUBDISTRICT				
KINO SOUTH SUBAREA STANDARDS				
BUILDING MASSING STAN	DARDS	SPECIFIC REQUIRMENTS		
Articulation		1 - Any building over 50 ft. wide		
Minimum unbroken buildin	g mass	must be broken down to read as a series of buildings no wider than		
Low-Rise Minimum (1)	50 Ft. Max A	50 ft. and should include a variety of facades.		
Mid-Rise Minimum (2)	150 Linear Ft. Max B *			
		150 continuous linear feet must be broken by a low-rise facade not to		
Building Height	exceed 4 stories or 54 ft. in height,			
Low-Rise Height	54 Ft. Max or 4 stories C	as shown in the Figure above.		
Mid-Rise Height	78 Ft. Max or 6 stories D*			
* Mid-Rise Height Incentive increase incentive is elected	only applicable when height			
more and a modified to disoloce	a by the Applicant			

D. Mid-Century Subdistrict

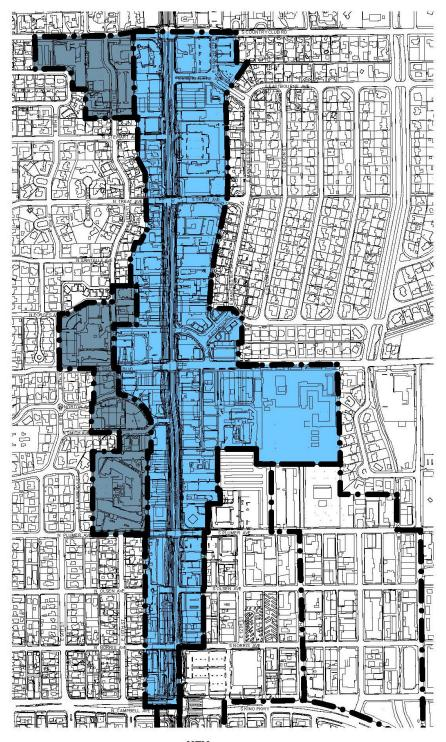
1. Composition

The Mid-Century Subdistrict includes the properties fronting on Broadway Boulevard between Norris Avenue and Country Club Road. The Mid-Century Subdistrict boundaries have been drawn to also encompass additional properties with higher-intensity underlying zoning (i.e., R-2, R-3, O-3, C-1 and C-2) surrounding Tucson Boulevard. (See Figure IV.D.1.: Mid-Century Subdistrict Map.)

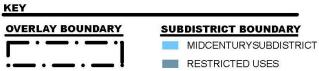
2. Character Description

The Mid-Century Subdistrict is characterized by its distinctive architectural features and commercial development pattern, including Broadway Village and the Chase Bank building, which anchor the eastern end of the SMD at Country Club Road. Adaptive Reuse of its unique mid-century buildings—which often feature narrow storefronts with smaller footprints that lend themselves to local businesses and incubator spaces—is strongly encouraged.

Figure IV.D.1: Mid-Century Subdistrict Map



SUNSHINE MILE DISTRICT MID-CENTURY SUBDISTRICT



3. Development Standards

a. Density

The maximum residential density permitted within the Mid-Century Subdistrict is 40 RAC.

b. Dimensional Standards

The dimensional standards illustrated in Figures IV.D.4.b(1)-(4) shall apply to all Projects within the Mid-Century Subdistrict.

c. Additional Development Standards within the Mid-Century Subdistrict

(1) Architecture

Newly constructed buildings shall provide windows, window displays, or visible activity on the ground floor for at least seventy-five (75) percent of frontage.

(2) Streets

Incorporate "Complete Streets" designs on Adjacent collectors and local streets, where appropriate, to improve access for all roadway users, including bicyclists and pedestrians.

d. Additional Standards Specific to Mid-Century Restricted-Use Area

(1) Building Height

New construction within the Mid-Century Restricted-Use Area may not exceed the building height of the existing Contributing Property, as measured between the highest part of the structure and the finished grade at the midpoint of the front façade of the structure, excluding chimneys, mechanical equipment, ornamental elements and other miscellaneous additions.

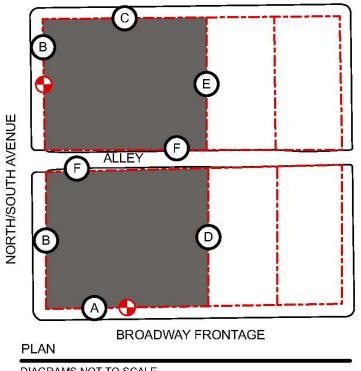
(2) Building Area Expansion

Building area expansion on properties within the Mid-Century Restricted-Use Area may not exceed twenty-five (25) percent of the floor area of the existing building(s).

- (3) Hours of Operation
 - Commercial Service and Retail uses within the Mid-Century Restricted-Use Area shall be limited to the following hours of operation.
 - (a) 7:00 a.m. to 9:00 p.m. Monday through Thursday
 - (b) 7:00 a.m. to 10:00 p.m. Friday
 - (c) 8:00 a.m. to 10:00 p.m. Saturday
 - (d) 8:00 a.m. to 9:00 p.m. Sunday
- (4) Rooftop amenities, such as patio seating and swimming pools, are not permitted.
- (5) The use of outdoor loudspeakers and amplifiers is prohibited.
- (6) Outdoor lighting shall be limited to 15 feet in height and shielded from Affected Residential Properties.
- (7) The Food Service establishment may serve alcoholic beverages with meals; however, an area separate from the Food Service use shall not be provided with tables, counter areas, and/or booths for persons to sit at primarily for service of alcoholic beverages operating as an Alcoholic Beverage Service establishment, unless:
 - (a) The Food Service establishment has 75 seats or more for the serving of meals at tables (seating at counters, in banquet rooms, and outdoor seating shall not count toward the 75-seat requirement) that are available at all hours of operation;
 - (b) The Alcoholic Beverage Service area does not exceed, in size, 25% of the Food Service floor area, including any Food Service outdoor area; and,
 - (c) The Alcoholic Beverage Service area does not have an outside public entrance separate from the main entrance to the Food Service use.
- (8) All required parking shall be accommodated onsite.
- (3)(9) Properties with access to an arterial or collector roadway must limit access to that arterial or collector whenever possible.

Figure IV.D.4.b(1): Mid-Century Subdistrict – Building Placement

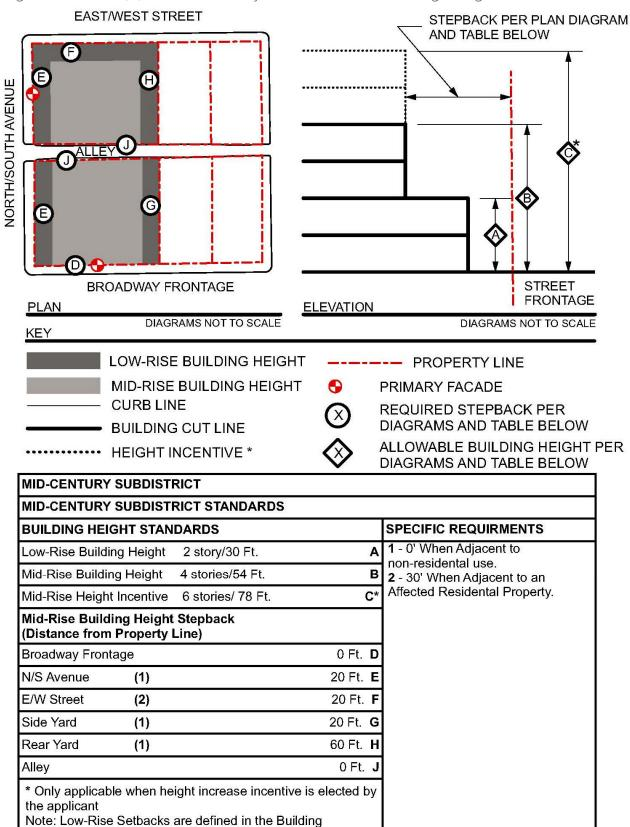
EAST/WEST STREET



BUILDABLE AREA CURB LINE PROPERTY LINE 0 PRIMARY FACADE REQUIRED SETBACK PER PLAN DIAGRAM AND TABLE BELOW

DIAGRAMS NOT TO SCALE

MID-CENTURY SUBDISTRICT				
MID-CENTURY SUBDISTRICT STANDARDS				
BUILDING PLACEMENT STANDARDS		SPECIFIC REQUIRMENTS		
Street Setback (distance from Property Line) (1)		1 - Street Setback is defined as the		
Broadway Frontage	0 Ft. A	line at which construction of a building facade is to occur on a lot.		
N/S Avenue	0 Ft. B	A Street Setback runs parallel to,		
E/W Street (2)	0 Ft. C	and is measured from, street front property lines and is established to		
Yard/Alley Setback (Distance from Property Line)	create an even building facade line			
Side Yard (3)	0 Ft. D	on a street. Street Setback applies to street frontage only (both		
Rear Yard (3)	0 Ft. E	primary and secondary streets at corner lots) and only applies when		
Alley	0 Ft. F	new building footprint exceeds		
		25% of the site area. Where applicable 75% of new building		
		frontage must be located at or near the Street Setback. 2 - Adjacent to Affected Residential Property, comply with prevailing setback. 3 - 30' When Adjacent to an Affected Residential Property.		

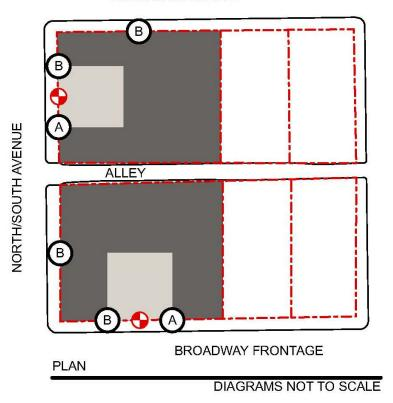


Placement Standards

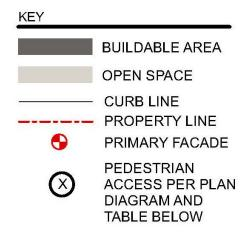
Figure IV.D.4.b(2): Mid-Century Subdistrict - Building Height

Figure IV.D.4.b(3): Mid-Century Subdistrict – Open Space

EAST/WEST STREET



MID-CENTURY SUBDISTRICT



MID-CENTURY SUBDISTRICT STAN	DARDS
OPEN SPACE STANDARDS	
Lot Coverage	
Maximum Lot Coverage (1)	100%
Open Space	
Open Space at Multi-Unit Dwelling (2,3	3,4) 30 sqft/DU (5)
Open Space at Non-Residential	Min. 10% Lot area
Min. Landscaped Area 4	0% Open Space (7)
Pedestrian Access	
Pedestrian Access to Open Space	Required A
Main Entrance Location (6) Prin	nary or Secondary St. B
Main Entrance Location (6) Prin	nary or Secondary St. E

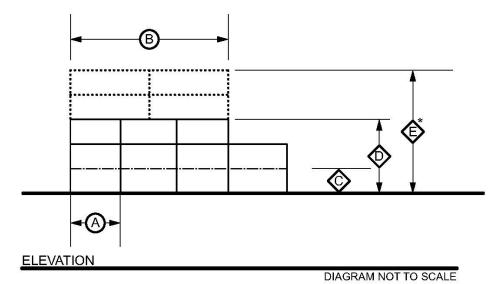
* New developments sites that exceed 1/4 Acre are required to provide 30% of the Open Space required as Public Open Space.

** Covered, shaded Open Space (arcades, pergolas, etc.) can count toward the Open Space requirements

	SPECIFIC REQUIRMENTS
	1 - Covered by impervious surfaces
si.	such as but not limited to buildings,
)	drives, or parking. **
	2 - Usable Open Space does not
	need to be located on the ground -
'	green roof or terrace is acceptable.
ı	3 - Usable Open Space may be a
	combination of private and Public
	Open Space.*
	4 - Parking may not be counted as
e e	Open Space.
١.	5 - Open space at multi-dwelling is
	30 sq. ft. per dwelling unit or 30% of lot area, whichever is greater.
	6 - Main entrance location shall be
	directly accessed from a sidewalk
	along a street rather than from a
	parking lot.
	7 - Minimum landscape requirement
	applies only to Public Open Space.
	8 - Adaptive Reuse projects on sites
	under 1/2 Acre are exempt from the
	Louis de S

Open Space requirements

Figure IV.D.4.b(4): Mid-Century Subdistrict – Building Massing



BUILDING ELEVATION

THOOR LINE

GROUND PLANE

HEIGHT INCENTIVE *

REQUIRED ARTICULATION PER DIAGRAMS AND TABLE BELOW

ALLOWABLE BUILDING HEIGHT PER DIAGRAMS AND TABLE BELOW

MID-CENTURY SUBDISTRICT				
MID-CENTURY SUBAREA STANDARDS				
BUILDING MASSING STANDA	RDS	SPECIFIC REQUIRMENTS		
Articulation		1 - Any building over 35 ft. wide must be broken down to read as a series of buildings no wider than		
Minimum unbroken building r	nass			
Low-Rise Minimum (1)	50 Ft. Max A	35 ft. and should include a variety of facades.		
Mid-Rise Minimum (1)	50 Ft. Max A	2*- Mid-rise facades of more than		
Mid-Rise Minimum (2)	75 Linear Ft. Max B *	75 continuous linear feet must be broken by a low-rise facade not to		
Building Height	exceed 2 stories or 30 ft. in height,			
Low-Rise Height	30 Ft. Max or 2 stories C	as shown in the Figure above.		
Mid-Rise Height	54 Ft. Max or 4 stories D			
Mid-Rise Height Incentive	78 Ft. Max or 6 stories E*			
* Mid-Rise Height Incentive onl increase incentive is elected by				